











SR 29 LaBelle Bypass Feasibility Study

March 12, 2025
Stakeholder Meeting

Outline of Today's Presentation

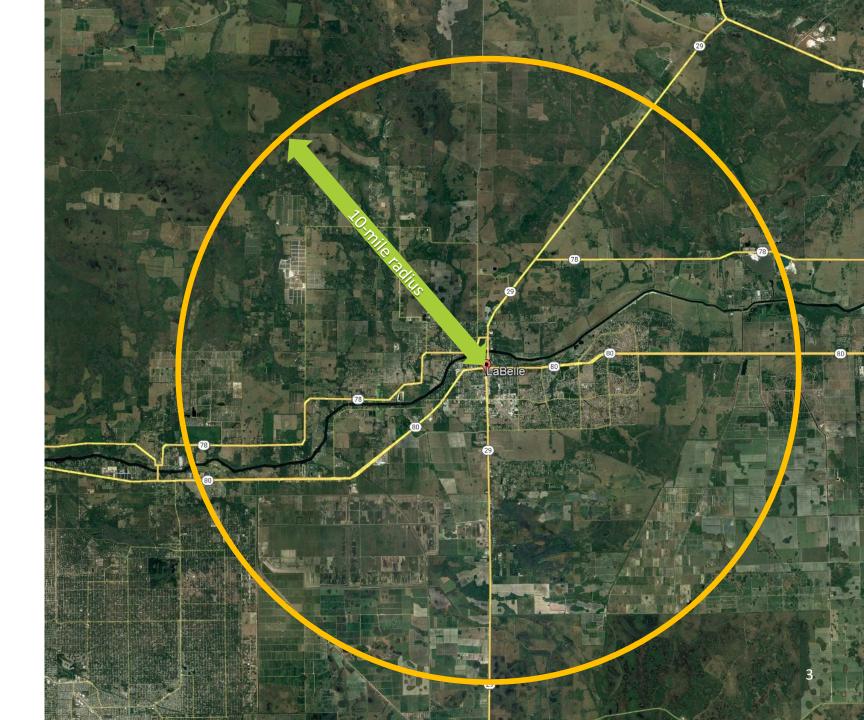
- Scope of Work
- Schedule
- Stakeholders
- Potential issues and opportunities
- Existing Conditions and Field observations



Scope of Work

- Evaluate the feasibility of an alternative corridor for S.R. 29 which would bypass the City of LaBelle
- 10-mile radius limit
- Will Include:
 - Existing Conditions Analysis
 - Alternatives Evaluation
 - Stakeholder Coordination





Schedule

10-month schedule

First Stakeholders Meeting – TODAY (March 12, 2025)

Second Stakeholders Meeting – Late Spring 2025

Public Information Meeting – Mid Summer 2025

Final Documents – Late Summer 2025



Stakeholders

- LaBelle Downtown Revitalization Corporation
- The Greater LaBelle Chamber of Commerce
- Conservancy of Southwest Florida
- Immokalee Water and Sewer District
- Second Bridge Group
- Rotary Club
- Local Businesses
- SFWMD














Potential Issues & Opportunities River Crossings

Existing crossing at SR 29 drawbridge

 The nearest bridge to the west is 4.5 miles away (Fort Denaud Swing Bridge)

 The next bridge to the west is 11.2 miles away (Lee County Alva Draw Bridge)

 The nearest bridge to the east is 22 miles away (Moore Haven Bridge)





Existing Conditions

- Major Roadways
 - Context Class
 - Right of Way
- Intersections
- Existing Structures
- Freight
- Crashes, Statistics, and Safety
- Socio Cultural
 - Population
 - Demographics
 - Land Suitability

Environmental and Cultural

- Wetlands and Surface Waters
- Water Quality
- Floodplains
- Soils and Potential Contamination
- Protected Plants and Animals
- Cultural Resources
- Section 4(F)

Land Use

- Property Ownership
- Existing and Future Land Use
- Community Plans



Existing Conditions

Safety

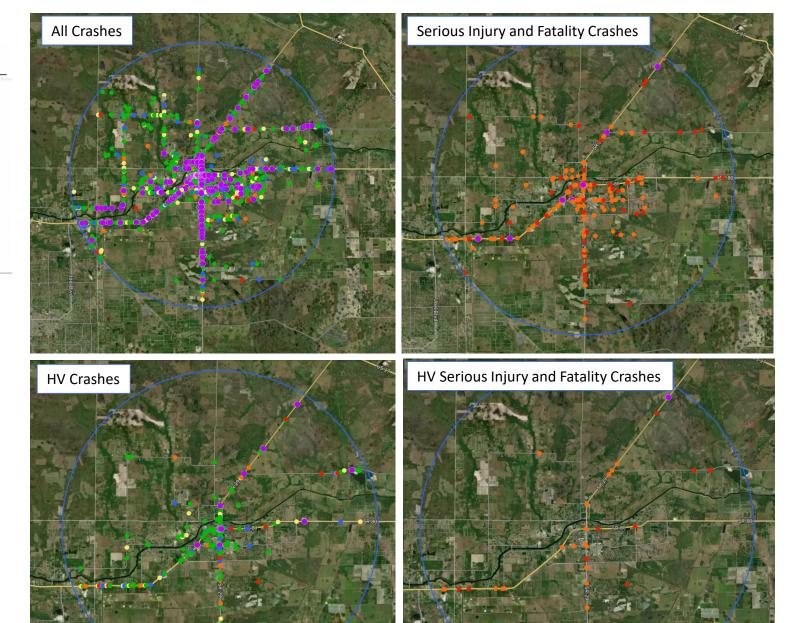
Crash Severity



-Heavy Vehicle

- Initial general review of 10 years and 9 months of data for all crashes with some focus on Heavy Vehicle (HV) crashes.
- More detailed analysis of 5 years and 10 months of data along
 - SR 29
 - SR 78
 - SR 80
 - Cowboy Way
 - Helms Road
- Detailed analysis included review of hard copy crash reports for fatal crashes



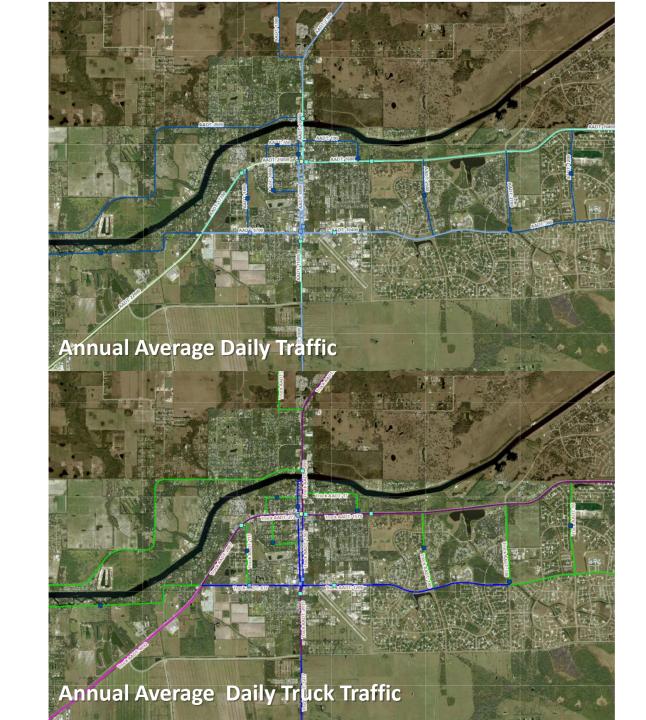


1/1/2014 - 10 9/20/2024

Existing ConditionsFreight Traffic

SR 29 and SR 80 are both truck routes and carry substantial truck traffic.

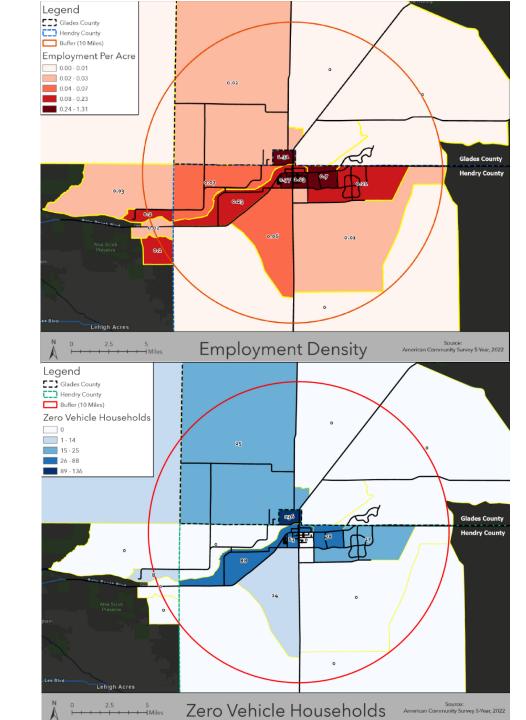
- Total Volumes
- Truck Volumes
- Truck Classifications
- Time of Day Volumes
- Origins and Destinations





Existing ConditionsSociocultural

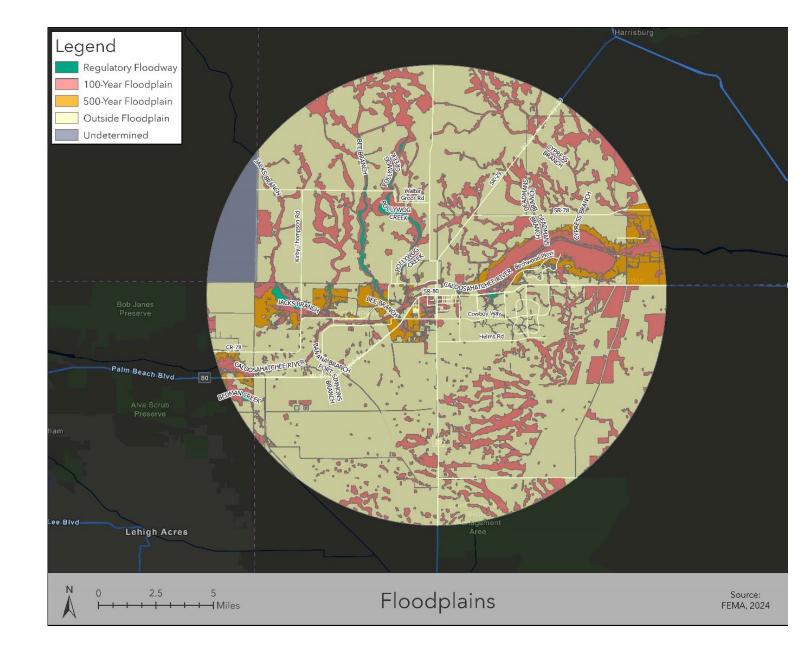
- Census Block Groups
- Median Age
- Median Income
- Employment Density
- Zero Vehicle Households
- Minority Population
- Households Below Poverty Level





Existing ConditionsWater resources permitting

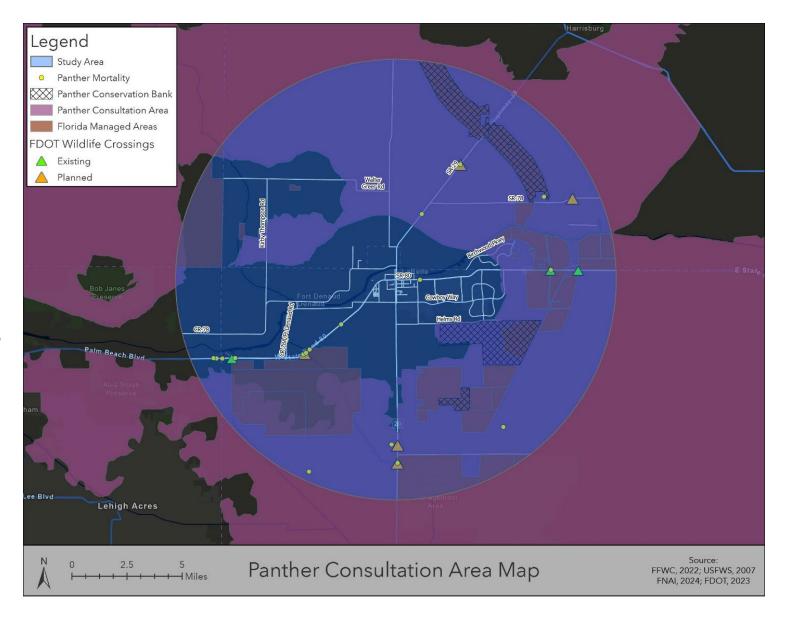
- Wetlands and Surface Waters
- Water Quality
- Floodplains





Existing ConditionsEnvironmental

- Numerous conservation lands or conservation easements
- Federally protected animal species
- USFWS Consultation Areas
- Critical Habitats for animal and plant species
- Threatened plant species
- State and federally endangered plants (four federally endangered)
- Also, several unlisted species of concern
 - Florida Black Bear
 - Bald and Golden Eagles
 - Bats





Existing ConditionsCultural Resources

285 cultural resource sites documented

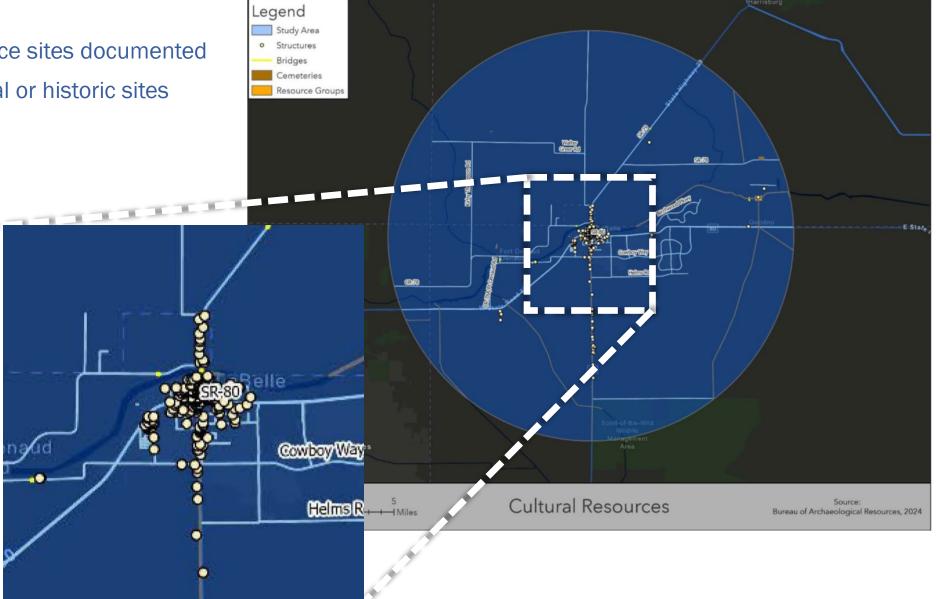
• 43 are archeological or historic sites

16 resource groups

8 cemeteries

8 bridges

215 structures

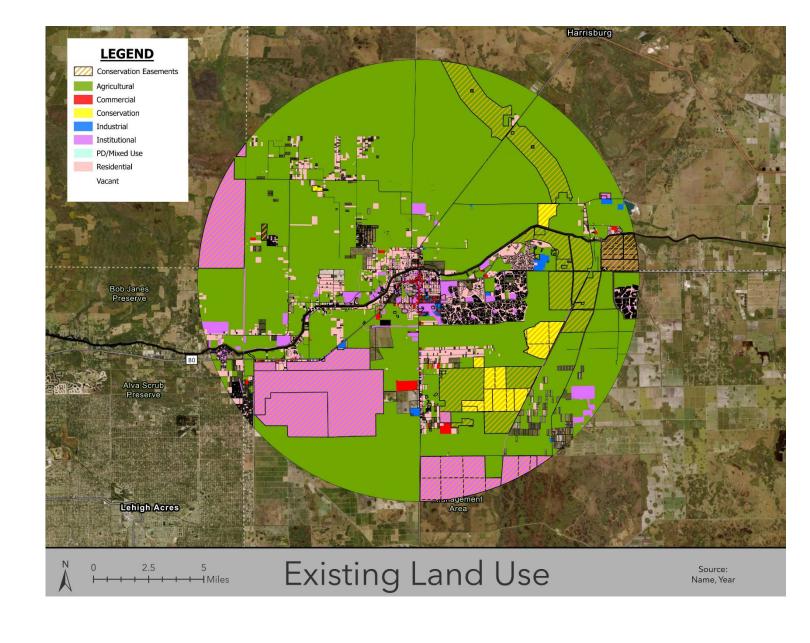




Existing ConditionsLand Use – Easements

Widely varied land uses

- Residential
- Agricultural
- Commercial
- Industrial
- Institutional
- Conservation lands Numerous conservation easements





Potential Issues & Opportunities Additional considerations

What additional potential issues and opportunities do you see for evaluating a bypass in the LaBelle area?

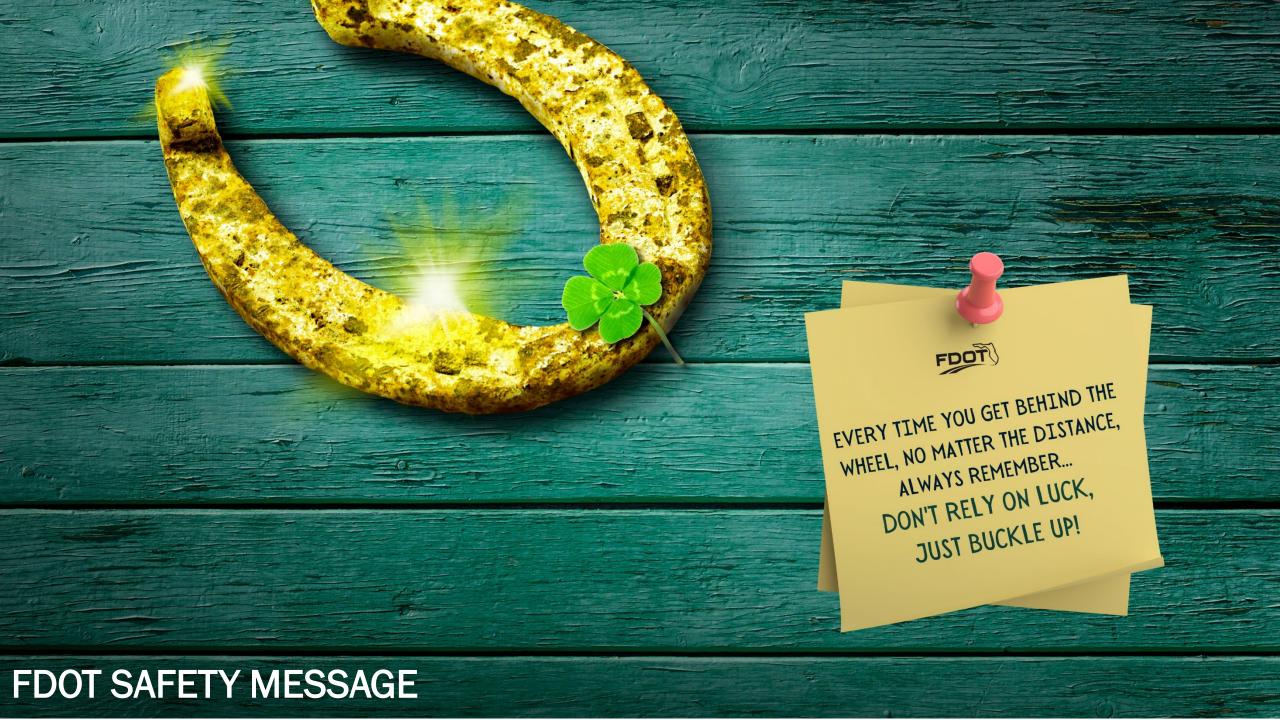


Overall Process

- Public Outreach
- Agency Coordination and Engagement
- Existing Conditions
- Modified Methodology Memorandum
- Define Initial Corridors
- Alternatives Evaluation

- Field observations December 12, 2024
- Existing Conditions Report -January 27, 2025

















QUESTIONS?

Vitor Suguri FDOT D1 Project Manager Vitor.Suguri@dot.state.fl.us (239) 225-1959 Theo Petrisch
Consultant
Task Manager
tap@landisevans.com
(407) 453-4161