







### CR 887 (OLD US 41) PROJECT DEVELOPMENT & ENVIRONMENT STUDY

From US 41 to Lee County Line and Collier County Line to Bonita Beach Road

Spring 2025





FDOT's Compass provides additional strategic focus to the work of the agency.

#### "Safety is the true north and top priority while communities are at the center of everything we do"

Performance measures and targets help us achieve our goals and set investment policies.



	We are here			
Planning	지 PD&E 문 Study	Buge Design	Right-of- Way	Luce 2 Construction
<ul> <li>Existing Conditions</li> <li>Needs and Assessment</li> <li>LRTP, CFP, TIP</li> <li>Work Program</li> </ul>	<ul> <li>Purpose and Need</li> <li>Alternatives Analysis</li> <li>Environmental Studies</li> <li>Environmental Document Approval</li> </ul>	<ul> <li>Detailed Design</li> <li>Construction Plans</li> <li>Cost Estimates</li> <li>Permits</li> </ul>	<ul> <li>Appraisal</li> <li>Negotiations</li> <li>Acquisition</li> </ul>	• Build and Deliver
		FY27 and 28		

The Construction and Right-of-Way (property) acquisition phases are not currently funded.

## **Project Update Agenda**

- Project Background
- Preferred Alternative
- Drainage Analysis and Floodplain Compensation Status Update
- Project Cost
- Project Schedule





## **Project Description**

- Off-System Roadway between Naples and Bonita Springs
- Total Length: 2.73 miles (1.55 miles Collier, 1.18 miles Lee)
- 2 Major Intersections (US 41, Bonita Beach Road)
- Collier County Commercial/Industrial Heavy freight corridor
- Lee County Suburban Residential corridor
- 6 New Traffic Signals Proposed Along Corridor







# **Project Background**

#### **Project Goals**

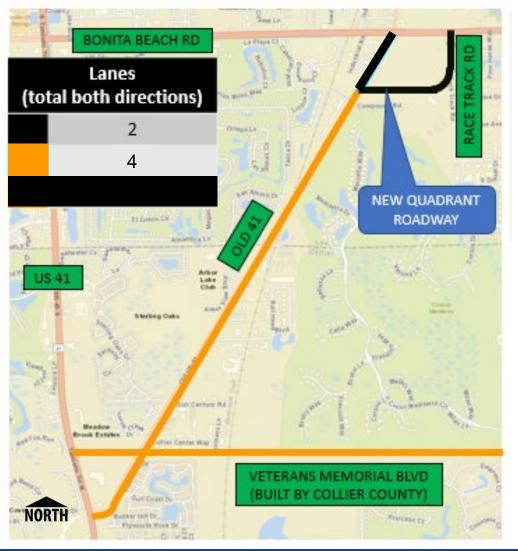
- Relieve congestion and accommodate future travel demand
- Improve safety for all users, including cyclists and pedestrians

#### **Project Need**

- Support increased industrial and residential development
- Sub-standard operating conditions



## **Preferred Alternative**

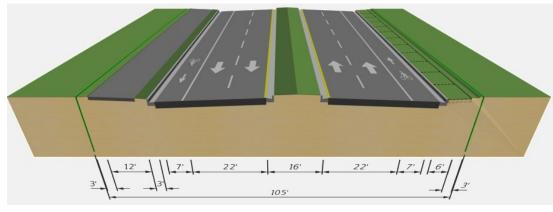


- Widen Old 41 from two lanes to four lanes south of former greyhound track
- Add new quadrant roadway south of Bonita Beach Road connecting to Race Track Road
- Add traffic signals at Veterans Memorial Boulevard, Rail Head Boulevard, Via Palacio Avenue, Mediterra Drive, and the new quadrant roadway



#### **FPID: 435347-1 Typical Sections**

Collier/Lee County Line to New Quadrant Roadway





70'



### 435347-1 Cost Estimates (Lee County)

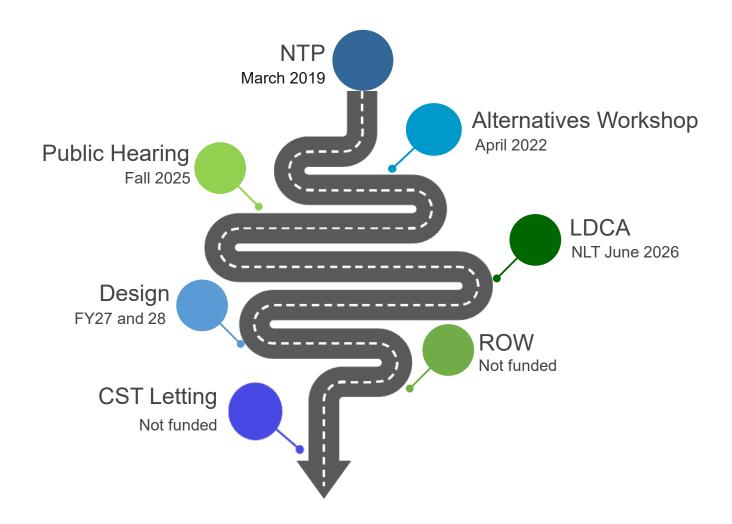
Phase	Status	Fiscal Year	FDOT Estimate	Lee LRTP	
Planning	Complete				
PD&E	On-going	2019-2024	\$800K	N/A	
Design	Programmed	2027	\$2.2 M (435374-2)	\$2.6 M (FY 26-30)	
ROW	Not funded	2099	\$5 M	\$5.8 M (FY 26-30)	
CEI	Not funded	2099	\$2.7 M	\$22.2 M (FY 31-35)	
Construction	Not funded	2099	\$26.8 M		

## 435110-1 & 435347-1: CR 887 (Old 41)

#### Timeline

Date	Milestone	
March 19, 2019	PD&E Start (NTP)	
April 4, 2022 (In-Person) April 19, 2022 (Virtual)	Alternatives Workshop	
Fall 2025	Public Hearing	
NLT June 2026	LDCA	

\*Schedule – subject to change\*













### **Project Contact**

#### **FDOT Contact**

Steven A. Andrews Project Manager

PO Box 1249, Bartow, FL 33830

(863) 519-2270

Steven.Andrews@dot.state.fl.us



