# Florida Department of Transportation District One Update on Current Projects

Sarasota/Manatee Metropolitan Planning Organization


February 28, 2022





## **Update on Current Area Projects**

- 1. 10<sup>th</sup> Avenue Complete Street Study
- 2. Palmetto Trails Network Project Development & Environment (PD&E) Study
- 3. Bradenton-Palmetto Connector Alternative Corridors Evaluation (ACE) Study
- 4. Desoto Bridge PD&E Study
- 5. Sarasota/Manatee US 41 Corridor Mobility and Safety Study (CMASS)
- 6. US 41 Transit Choices ConOps
- 7. US 41 Resurfacing from Edwards Drive to Magellan Drive
- 8. Cortez Corridor Visioning Plan

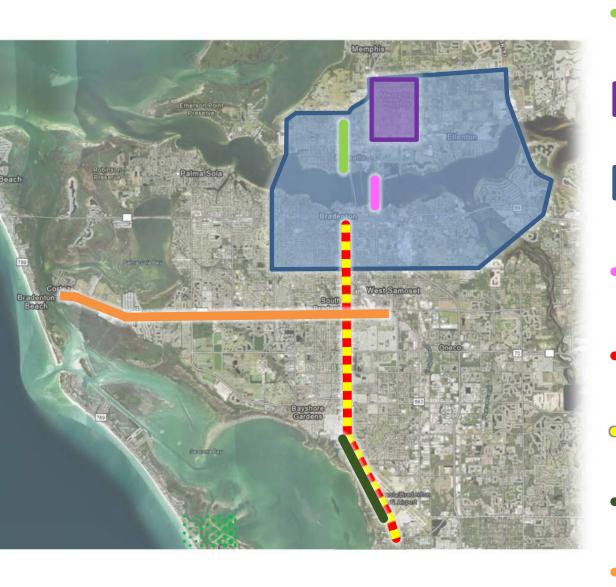












10<sup>th</sup> Avenue Complete Street Study [FPID: 433142-2]

Palmetto Trails Network PD&E Study [FPID: 444857-1]

Bradenton-Palmetto Connector ACE Study [FPID: 444843-1]

Desoto Bridge PD&E Study [FPID: 442630-1]

Sarasota/Manatee US 41 CMASS [FPID: 440154-1]

US 41 Transit Choices ConOps

US 41 Resurfacing from Edwards Drive to Magellan Drive [FPID: 444612-1]

Cortez Corridor Visioning Plan

#### 10th Avenue Complete Street Study [FPID: 433142-2]

• Limits: Riverside Drive to 17<sup>th</sup> Street

• Location: City of Palmetto

• **Description:** Multimodal improvements

• Status: Design Phase

Key Milestones:

Phase II Plans: Fall 2022

Public Meeting: Late 2022

Phase IV Plans: Spring 2023




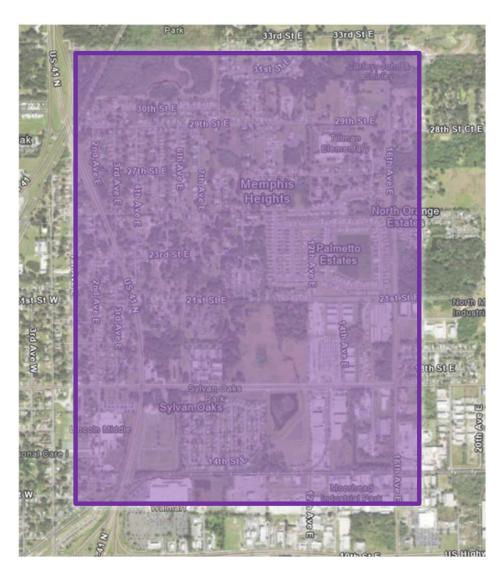




#### Palmetto Trails Network PD&E Study [FPID: 444857-1]

- Location: City of Palmetto
- Description: Study of trail system to connect NE Palmetto to Lincoln Park, Lincoln Tunnel, etc.
- Status: PD&E Study
- Key Milestones:
  - Public Meeting: 1/27/22 and 2/2/22
  - Public Hearing: Early 2023
  - PD&E Completion: Spring 2023





#### Bradenton-Palmetto Connector ACE Study [FPID: 444843-1]

• Location: Regional

#### Description:

- Determine capacity
   improvements to increase
   mobility between
   Bradenton & Palmetto
- US 301 is key component
- Status: ACE Study

#### Key Milestones:

- Kickoff Meeting: Early 2022
- Public Meetings: Spring & Fall 2022





#### Desoto Bridge PD&E Study [FPID: 442630-1]

• Limits: 21<sup>st</sup> Avenue W to US 19

(Bridge #130053)

Location: Manatee County

 Description: Improvements dependent on FPID 444843-1 – Bradenton-Palmetto Connector Ace Study

• Status: PD&E Phase

Key Milestones:

Begin PD&E: FY 2023

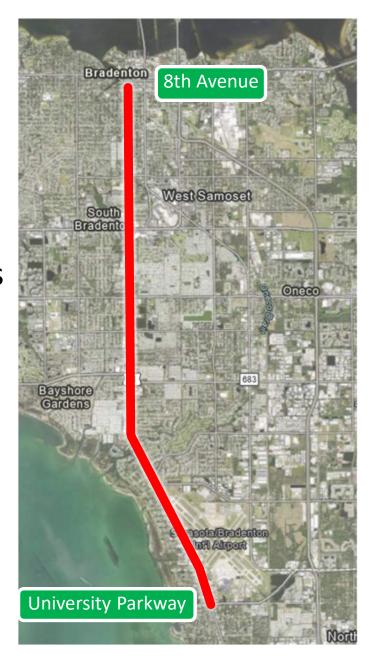
Design Build: FY 2025





#### Sarasota/Manatee US 41 CMASS [FPID: 440154-1]

- Limits: University Parkway to 8<sup>th</sup> Avenue (including Airport & Downtown Bradenton transit hubs)
- Location: Regional
- Description: Enhance multimodal mobility (including transit prioritization options) & safety conditions along US 41/US 41 Business corridor
- Status: Feasibility Study Phase I
- Key Milestones:
  - Begin Public Outreach: Early 2022
  - Engineering & Environmental Review:Late Spring 2023
    - Phase I Completion: Late Spring 2023



#### US 41 Transit Choices ConOps [Sarasota Manatee MPO project]

• Limits: University Parkway to 8<sup>th</sup> Avenue

Location: Regional

 Description: Evaluate operating characteristics, potential risks associated with implementation, justification and analysis of the proposed system changes along US 41/US 41 Business corridor

• Status: ConOps Study

Key Milestones:

Scenario Analysis: Spring 2022

Engineering Assessment: Summer 2022

Project Completion: Late Fall 2022



### US 41 Resurfacing [FPID: 444612-1]

- Limits: Edwards Drive to Magellan Drive
- Location: Manatee County
- **Description:** Add median/resurface roadway/widen sidewalk
- Status: Design Phase
- Key Milestones:
  - Public Meeting: Late Spring 2022
  - Phase IIR Completion: Summer 2022
  - Phase IV Completion: Late Fall 2022





# Cortez Corridor Visioning Plan [FPID: TBD]

- Limits: Gulf Drive to 301 Blvd East
- Location: Manatee County
- Description: Enhance mobility and safety along Cortez Rd corridor

- Status: Corridor Vision Plan
- Key Milestones:
  - Concurrence from ManateeCounty on Study scope
  - Kickoff: April 2022





## Other Development Considerations [Along 44th Ave]





#### Manatee Logistics Area: Potential Plans

O 0.2 Miles

Created by: K. Kappler 11/24/21

This map was developed by the Manatee County Redevelopment & Economic Copportunity's Economic Development division. It is provided for general reference, is subject to change, and is not warranted for any particular use or purpose. Errors from non-coincidence of features from different sources may be present.





#### **CONTACT**

Richard (OJ) Oujevolk

Project Development Manager, Environmental Management
Florida Department of Transportation District One
(863) 519-2293
Richard.Oujevolk@dot.state.fl.us

