Welcome

SR 82 Safety Improvement Project Public Meeting

April 9, 2023 (virtual)

April 11, 2023 (in person)







TITLEVI

The Florida Department of Transportation is required to comply with various non-discrimination laws and regulations, including Title VI of the Civil Rights Act of 1964.

Public participation is solicited without regard to race, color, national origin, age, sex, religion, disability, or family status.

Persons wishing to express concerns about Title VI may do so by contacting either:

Cynthia Sykes
District One Title VI Coordinator

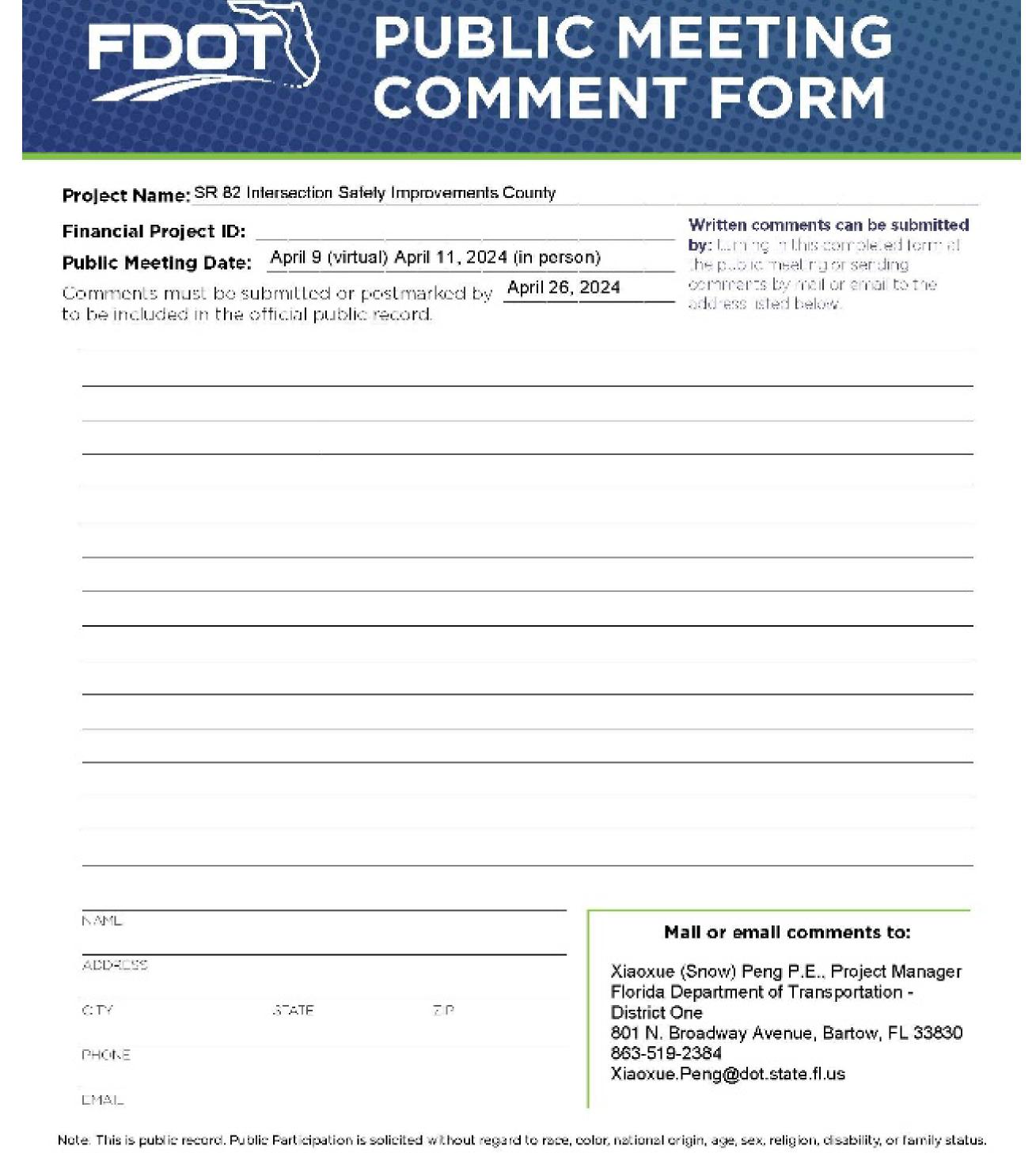
801 N. Broadway Avenue Bartow, Florida 33830 863-519-2287 Cynthia.Sykes@dot.state.fl.us Stefan Kulakowski
FDOT State Title VI Coordinator

605 Suwanee Street, Mail Station 65 Tallahassee, Florida 32399 850-414-4742 Stefan.Kulakowski@dot.state.fl.us



PROVIDE COMMENTS

Please provide your comments by April 26, 2024



Place a comment in the comment box at this meeting

OR

Mail your comment to: Xiaoxue (Snow) Peng, P.E. FDOT Project Manager Florida Department of Transportation District One PO Box 1249 Bartow, FL 33830-1249

OR

Submit your comment electronically via email:

Xiaoxue.Peng@dot.state.fl.us





www.swffroads.com (f) facebook.com/myFDOTSWFL (@) @myFDOT_SWFL (wmyFDOT_SWFL)



tavor comuniquese con nosotros. Nuestra representante en español es: Juan Martin (863) 296-8507.



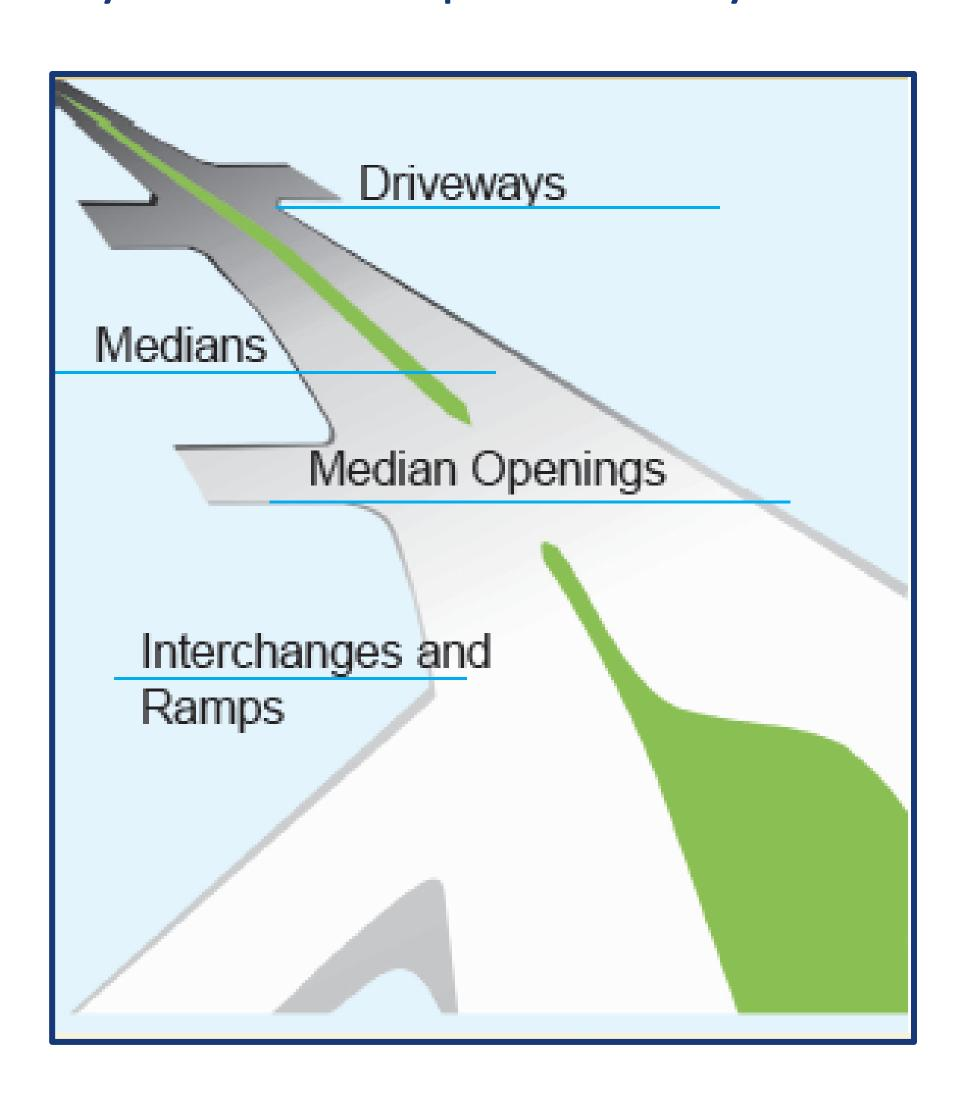




ACCESS MANAGEMENT

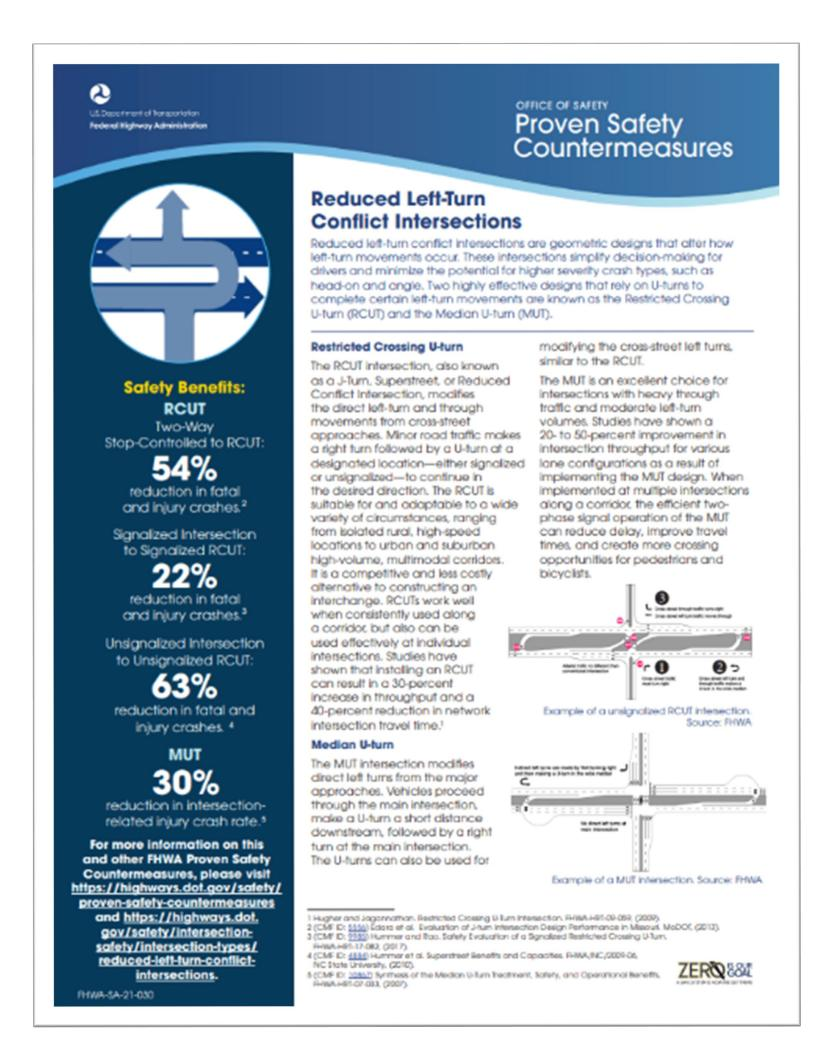
Access management is the coordinated planning, regulation, and design of access between roadways and land development. It promotes the efficient and safe movement of people and goods by reducing conflicts on the roadway system and at its interface with other modes of travel.

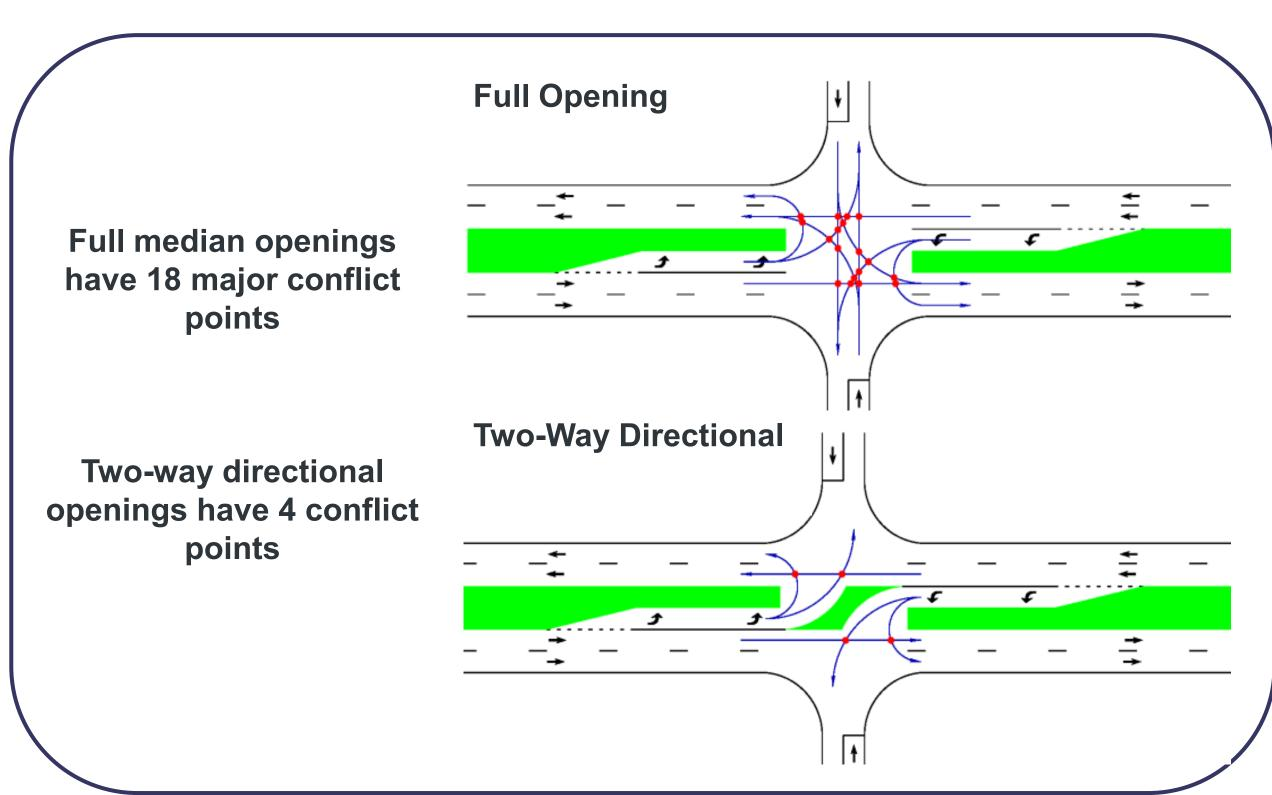
The purpose of access management is to provide access in a manner that preserves the safety and efficiency of the transportation system.



Conflict Points

- Areas where paths legally cross within an intersection
- Reducing the number of conflict points increases safety
- Per FHWA, converting to an unsignalized RCUT results in a 54% reduction in fatal and injury crashes



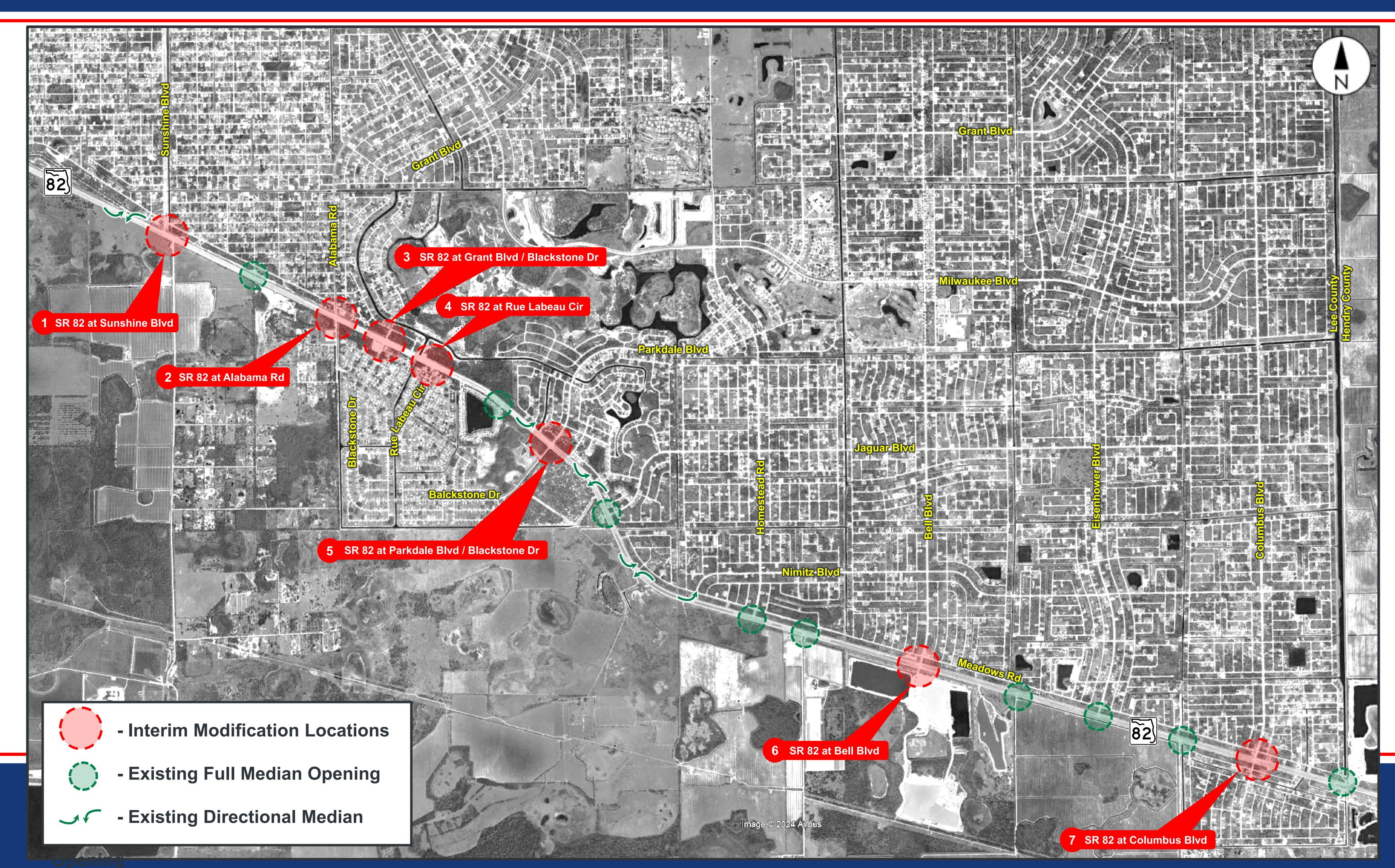


Unsignalized RCUT $\frac{54\%}{6}$ reduction injury/fatal crashes

Source: https://highways.dot.gov/safety/proven-safety-countermeasures/reduced-left-turn-conflict-intersections



PROJECT LOCATION MAP






PROPOSED IMPROVEMENTS

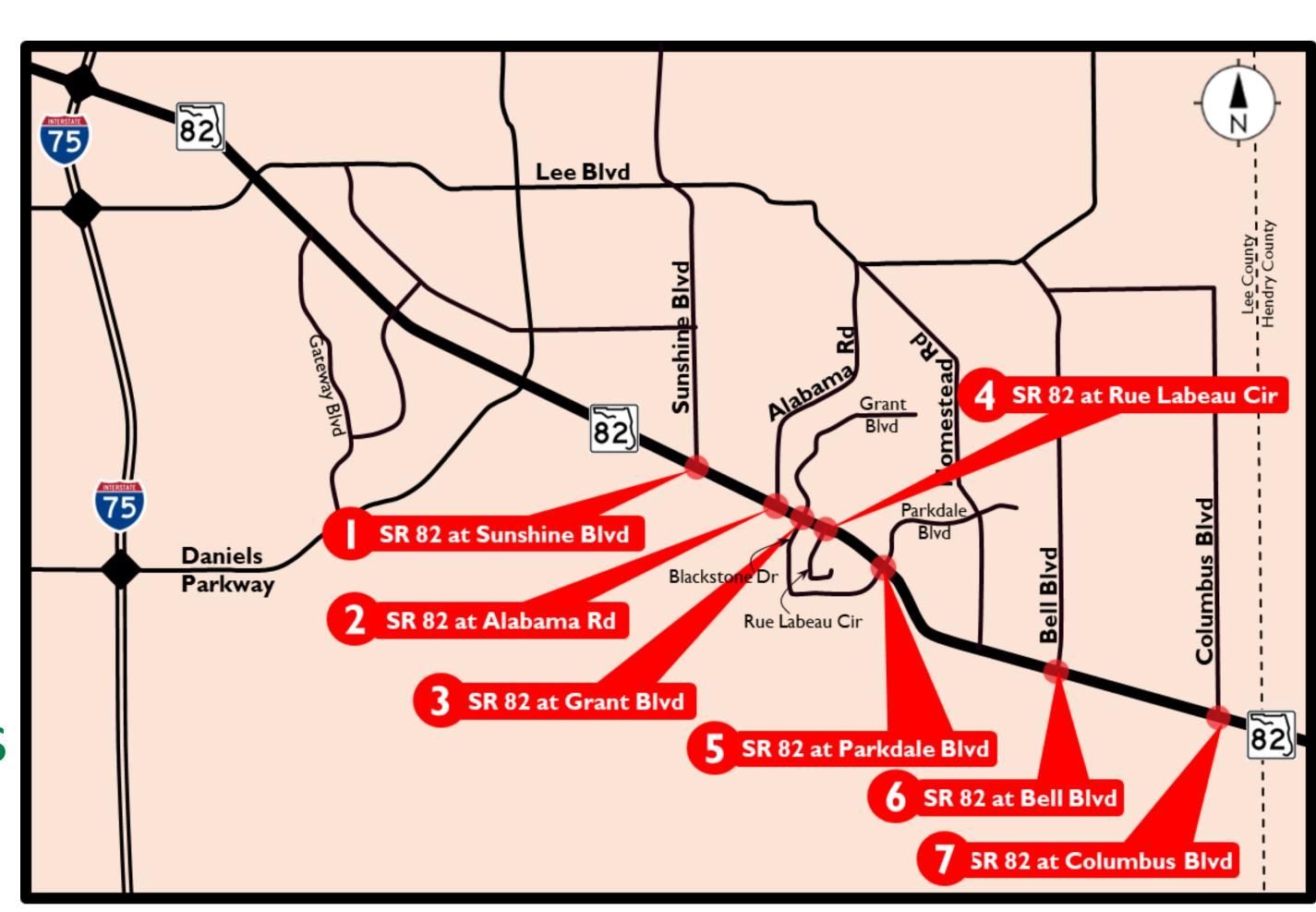
INTERIM IMPROVEMENTS

- Convert the full median openings to two-way directional median openings at seven intersections:
 - Sunshine Boulevard, Alabama Road, Blackstone Drive/Grant Boulevard, Rue Labeau Circle, Parkdale Boulevard, Bell Boulevard and Columbus Boulevard
- Install temporary curbing to restrict left-turn and through movements from sidestreets
- Implement in Summer 2024

ULTIMATE IMPROVEMENT

- Lee County will reconstruct Sunshine Boulevard as part of the Alico Road Extension, Phase 2
- Alternatives are being evaluated at the remaining six intersections, to include signalization and other several other intersection configurations to reduce left-turn conflicts

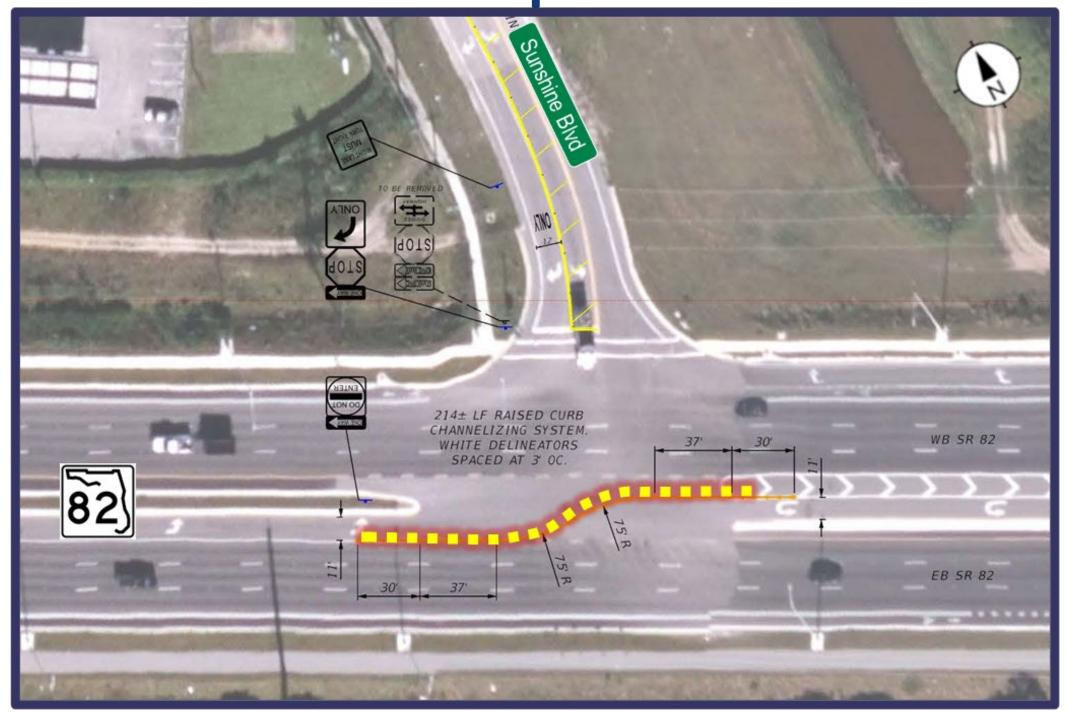




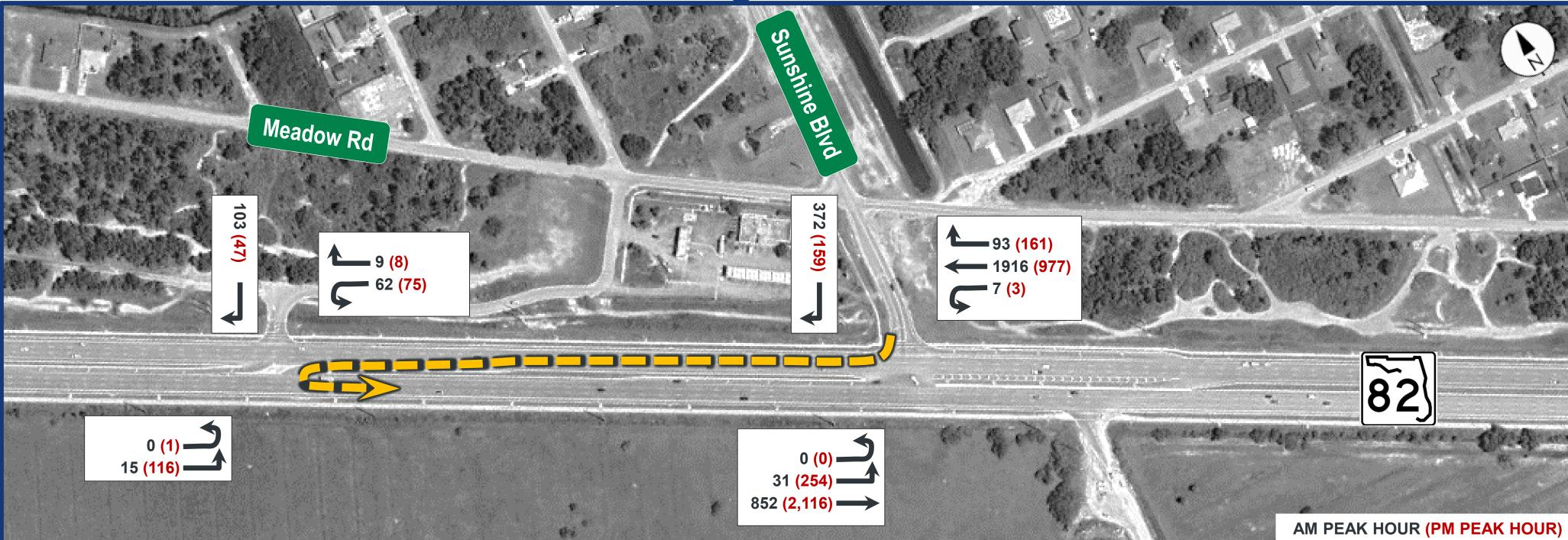


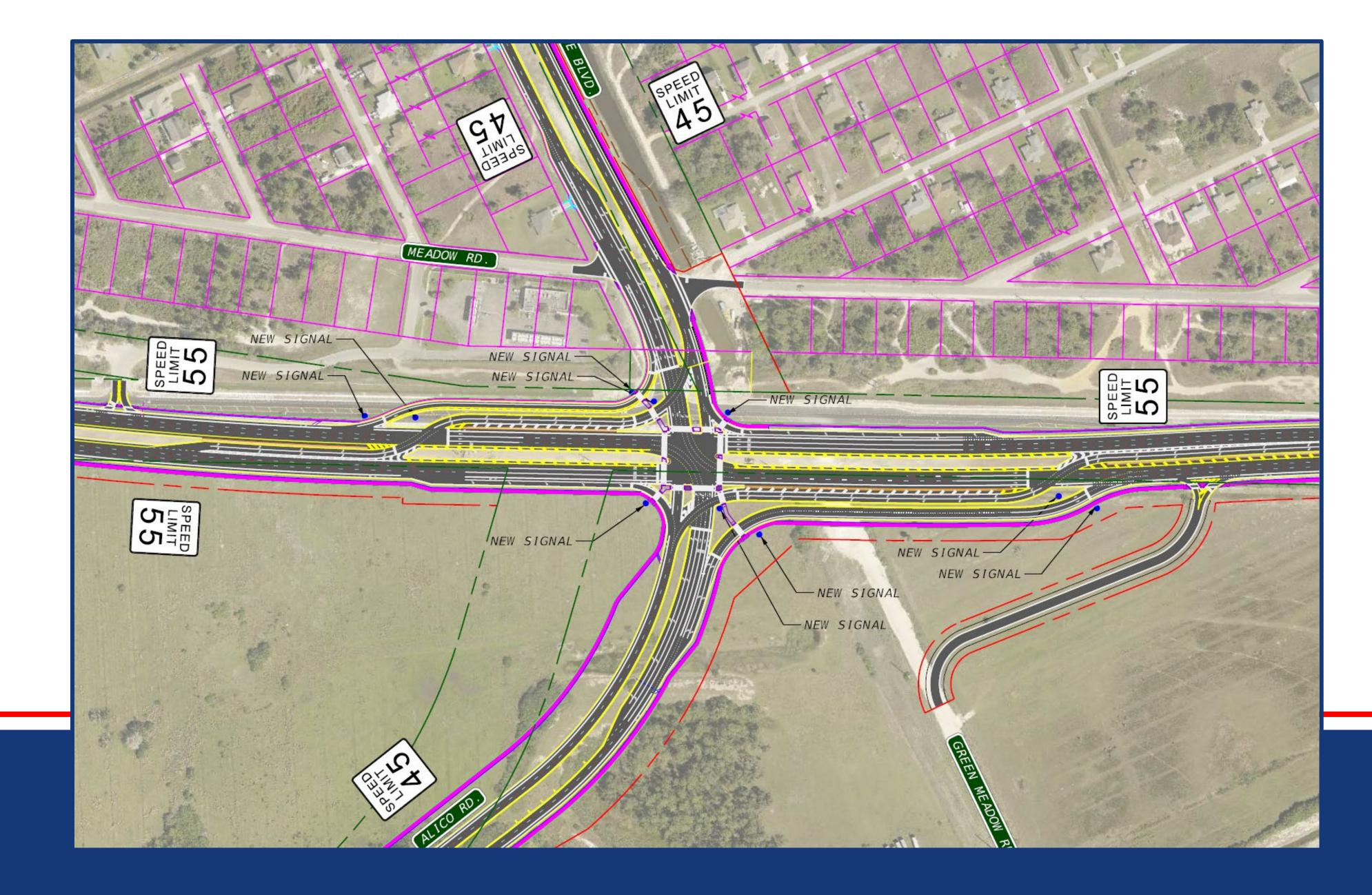
Sunshine Boulevard

Interim Improvement



Rerouted Turning Movement Volumes





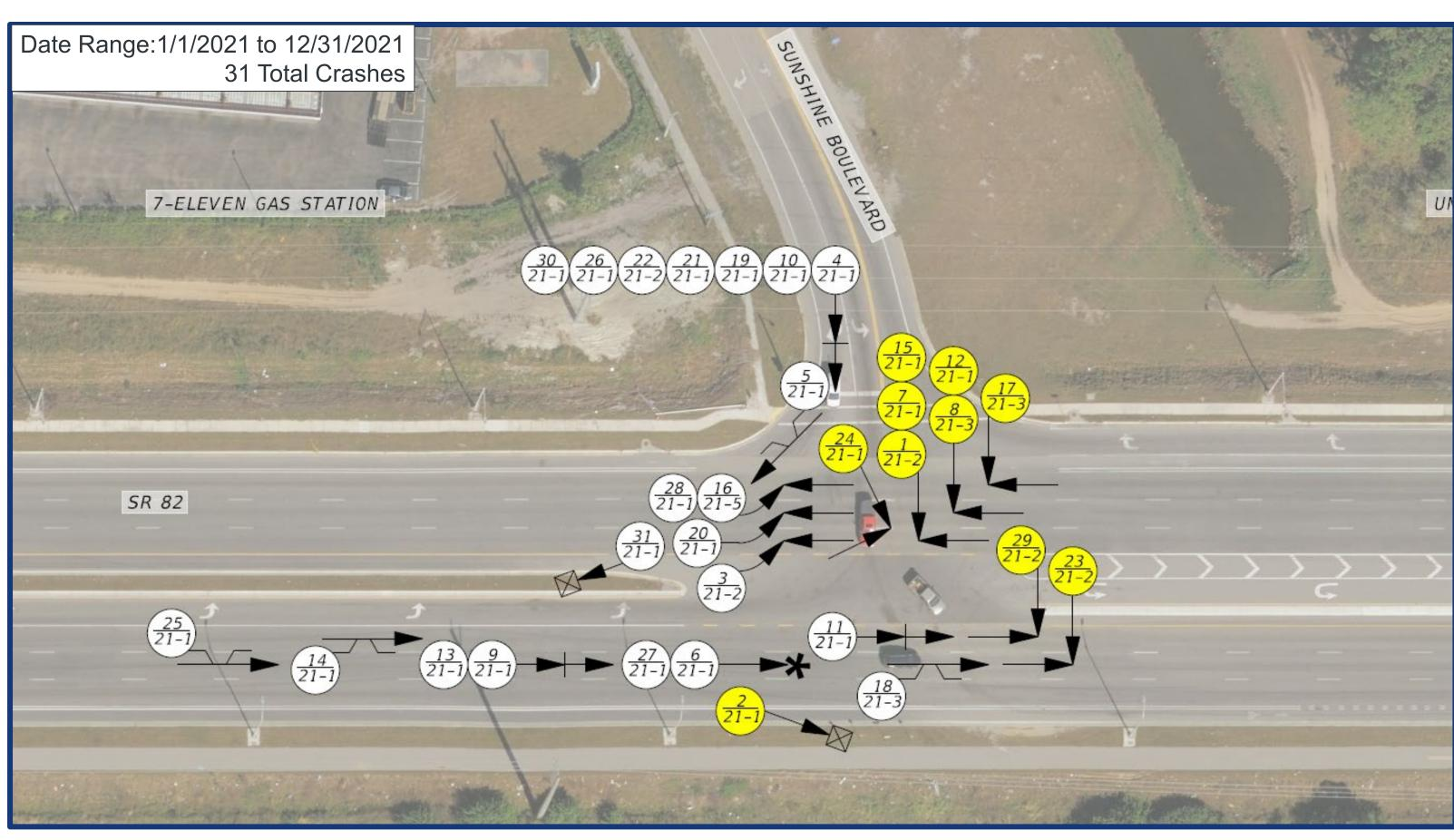
Ultimate Improvement by Lee County

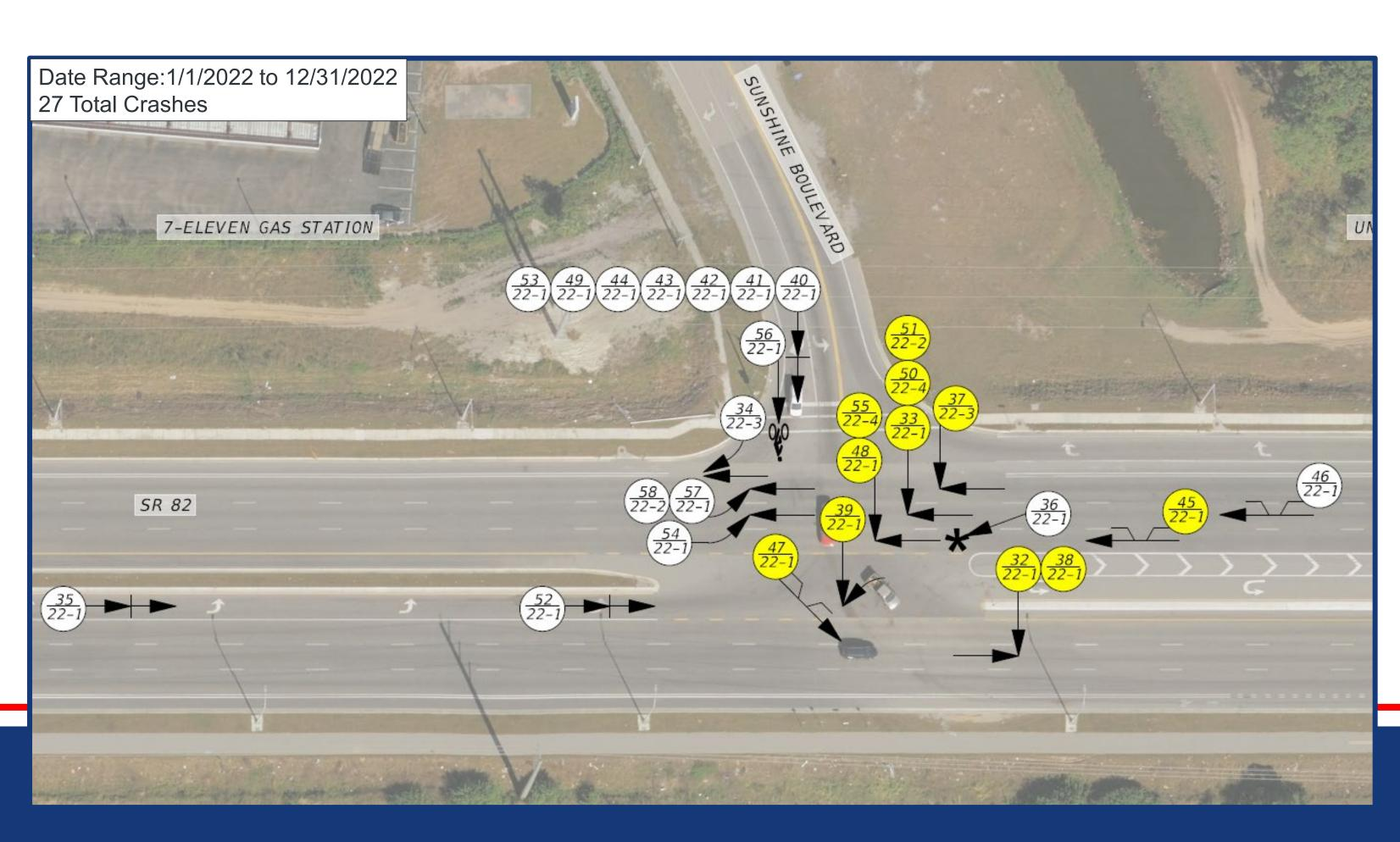
- Alico Road Extension, Phase 2
- Reconstruct intersection to a partial displaced left turn
- Public Meeting planned for Summer 2024
- Construction begin Mid-2026
- Project website <u>www.alicoroadextension.com</u>

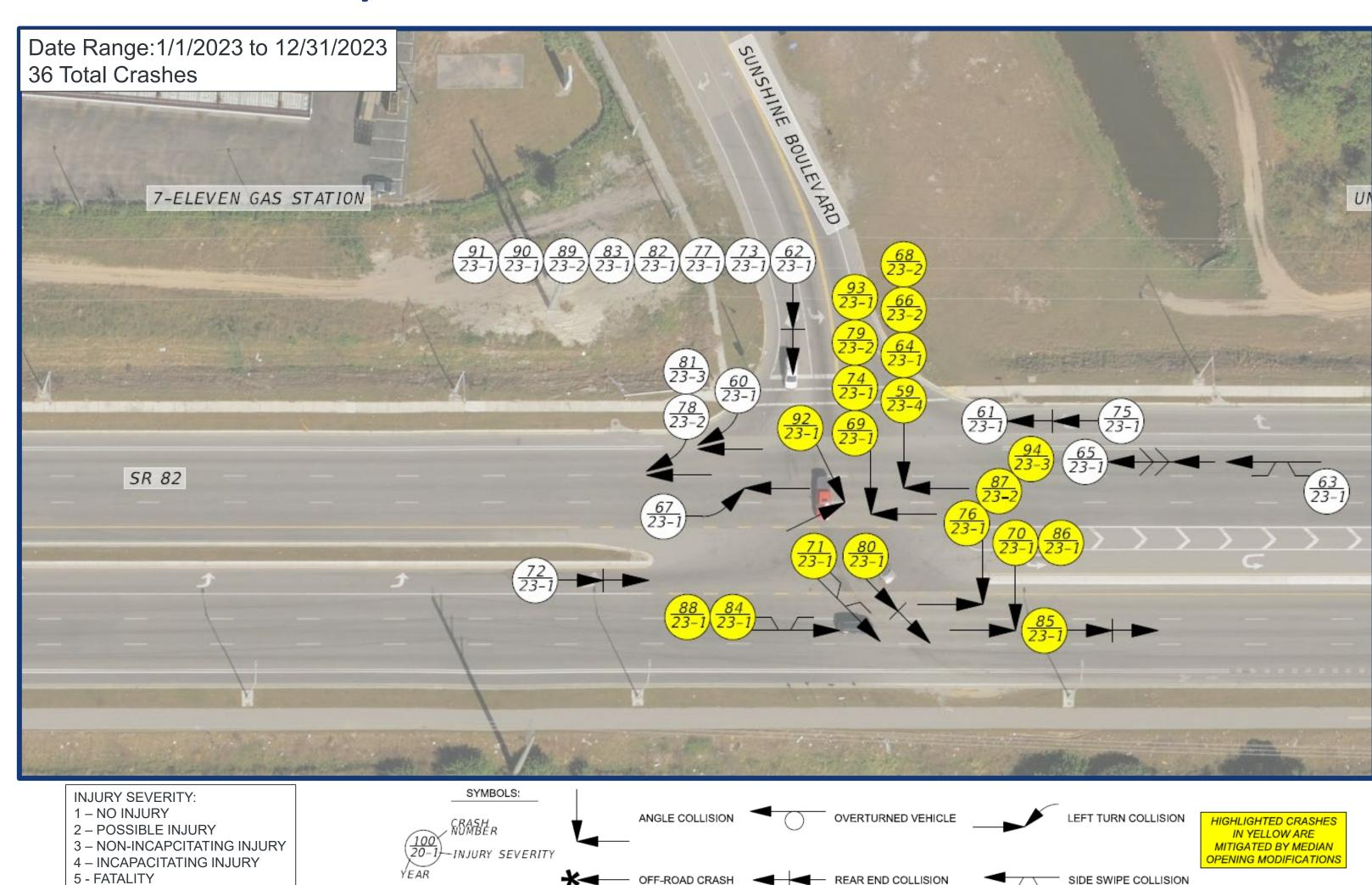


Sunshine Boulevard - Collisions

Collision History (3 years, 94 crashes)







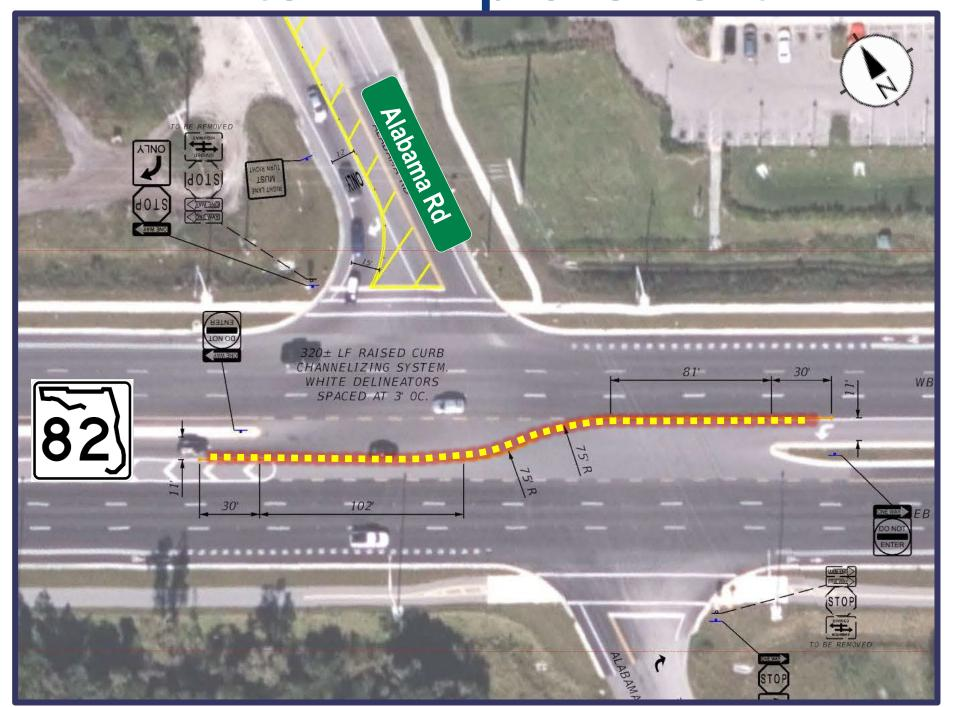
Median Opening Type		Reported Crash Totals 1/1/2021 to 12/31/2023						
	Proposed	Fatal and Incapacitating Crashes	Total Crashes	Correctible Crashes				
Existing				Left-Turn & Angle Crashes from Side Street	Rear End & Other	Sideswipe	Total	
Full	Directional	1	94	31	4	5	40	

OFF-ROAD CRASH REAR END COLLISION SIDE SWIPE COLLISION

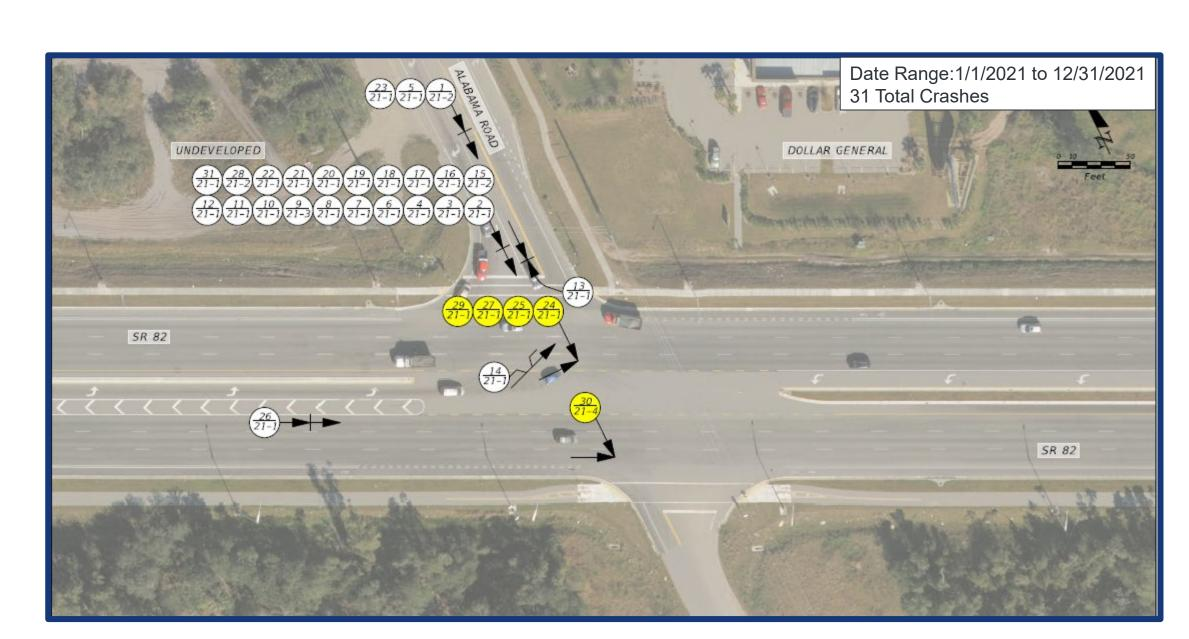


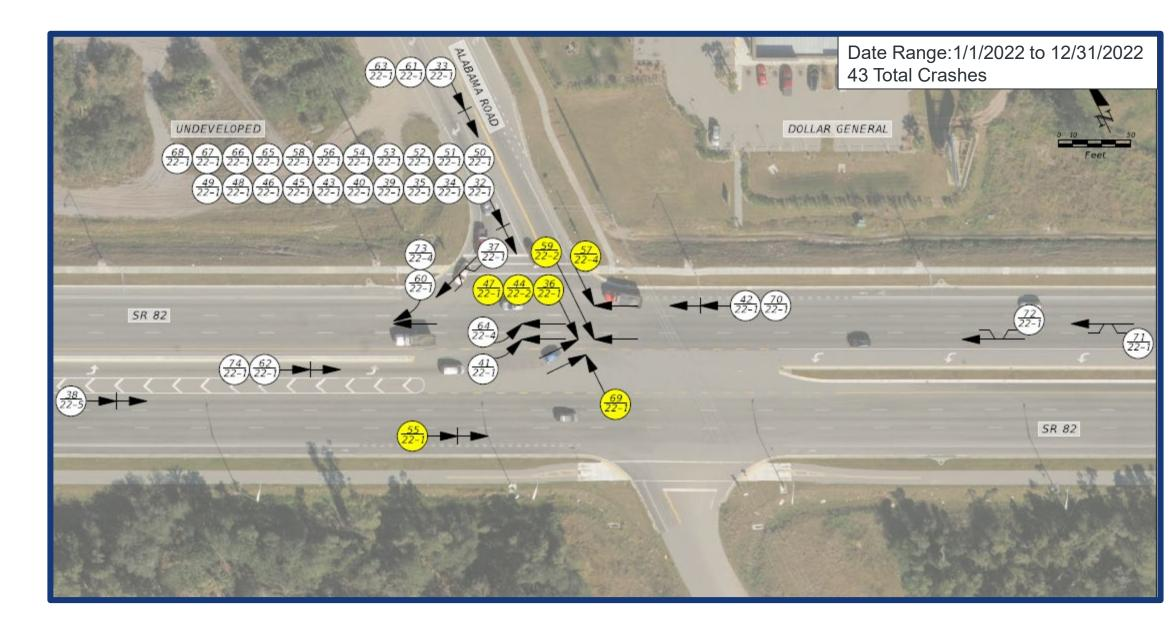
Alabama Road

Interim Improvement

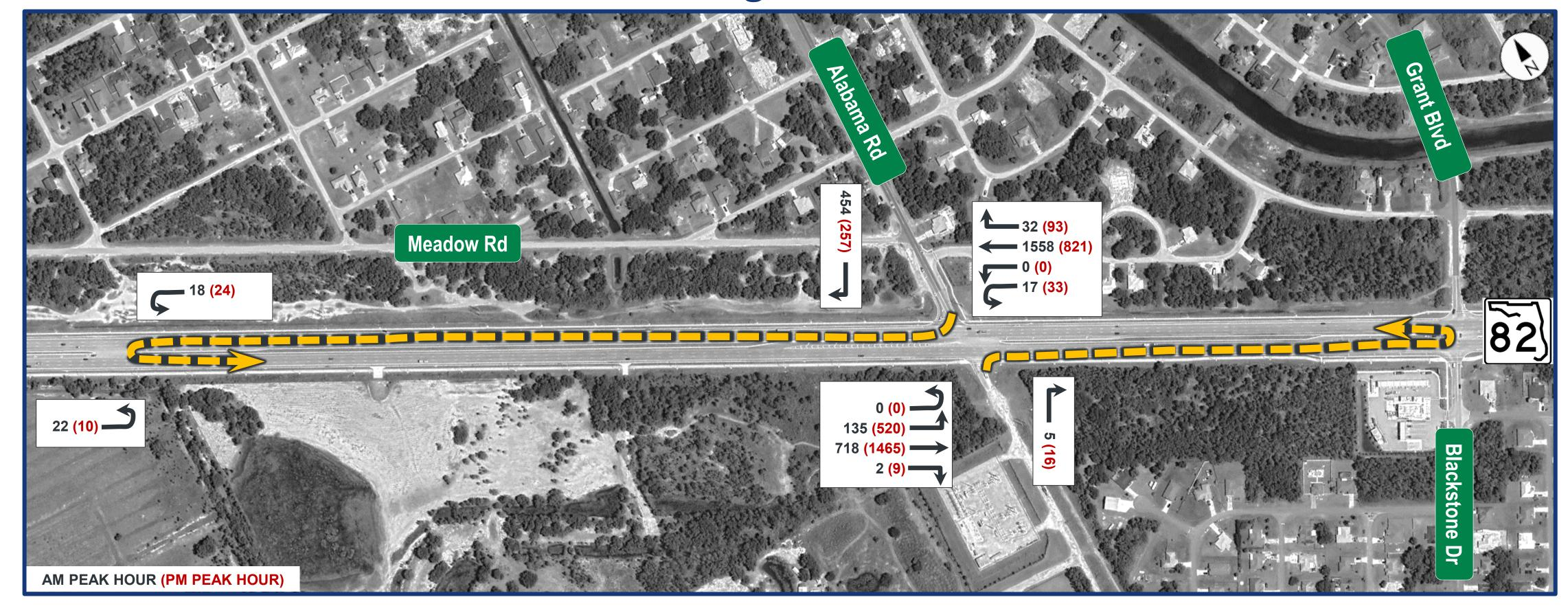


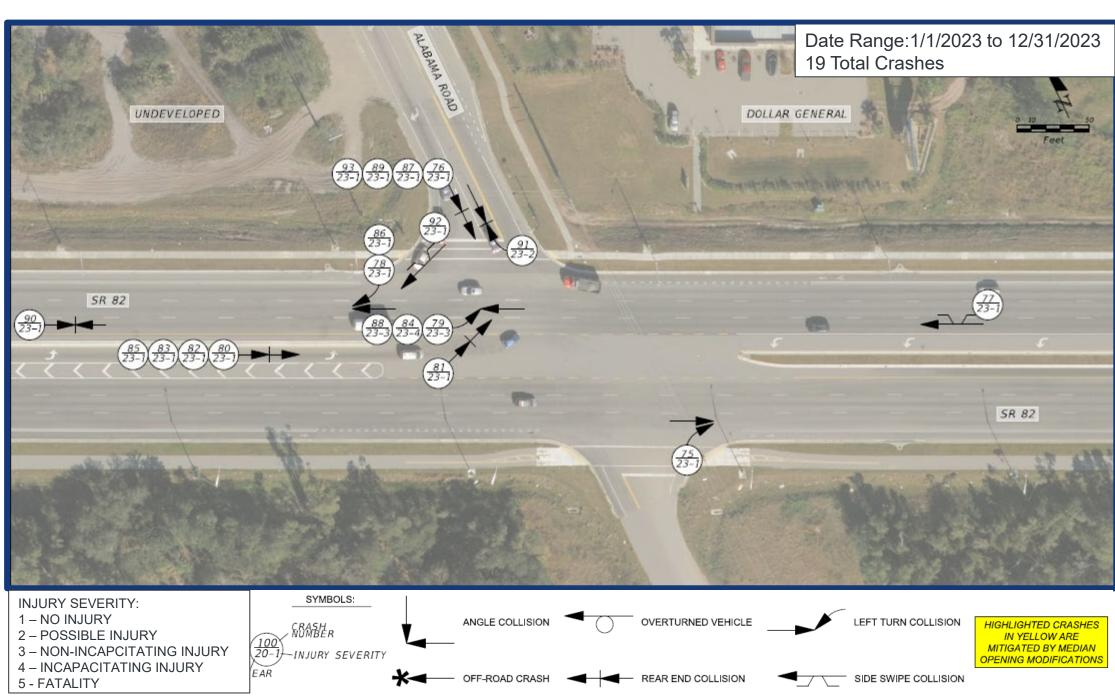
Collision History (3 years, 93 crashes)





Rerouted Turning Movement Volumes

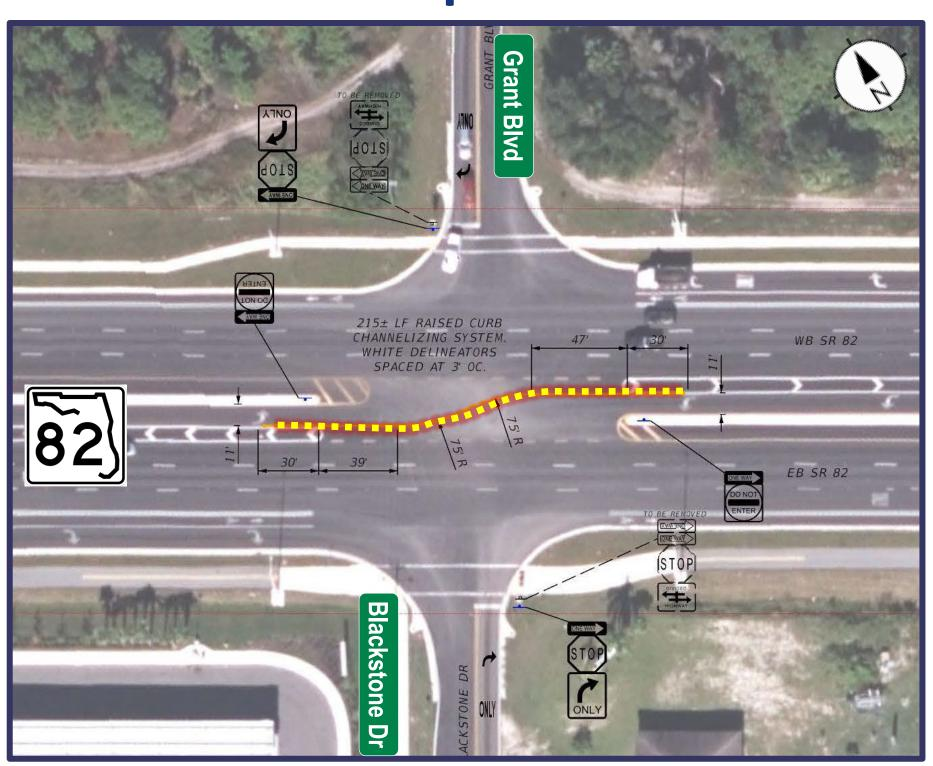




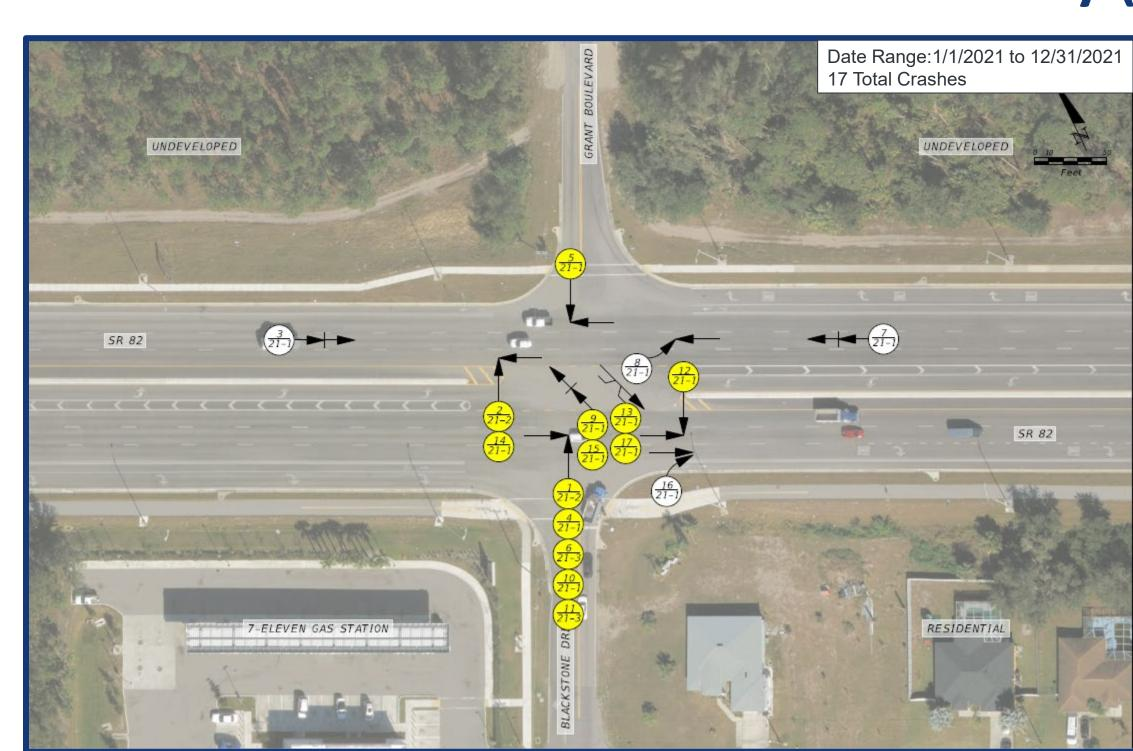
Median Opening Type		Reported Crash Totals 1/1/2021 to 12/31/2023					
				Correctible Crashes			
Existing	Proposed	Fatal and Incapacitating Crashes	Total Crashes	Left-Turn & Angle Crashes from Side Street	Rear End	Total	
Full	Directional	6	93	11	1	12	

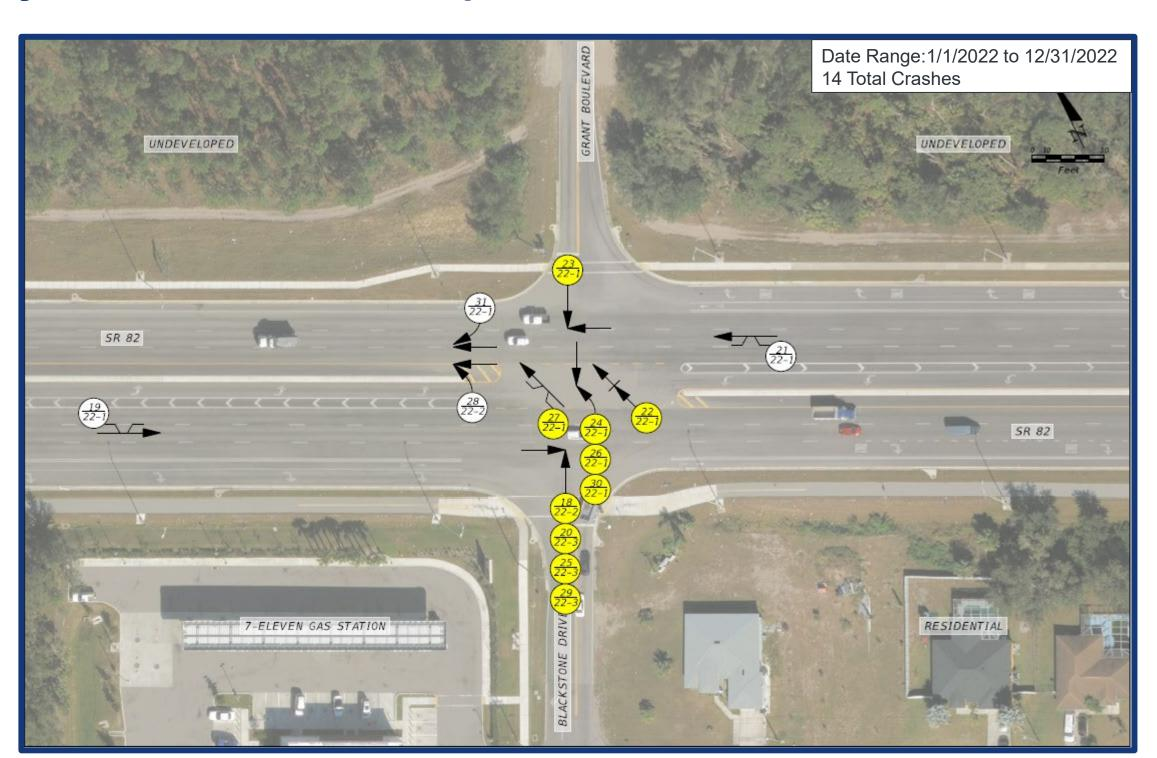
FDOT Grant Boulevard / Blackstone Drive

Interim Improvement

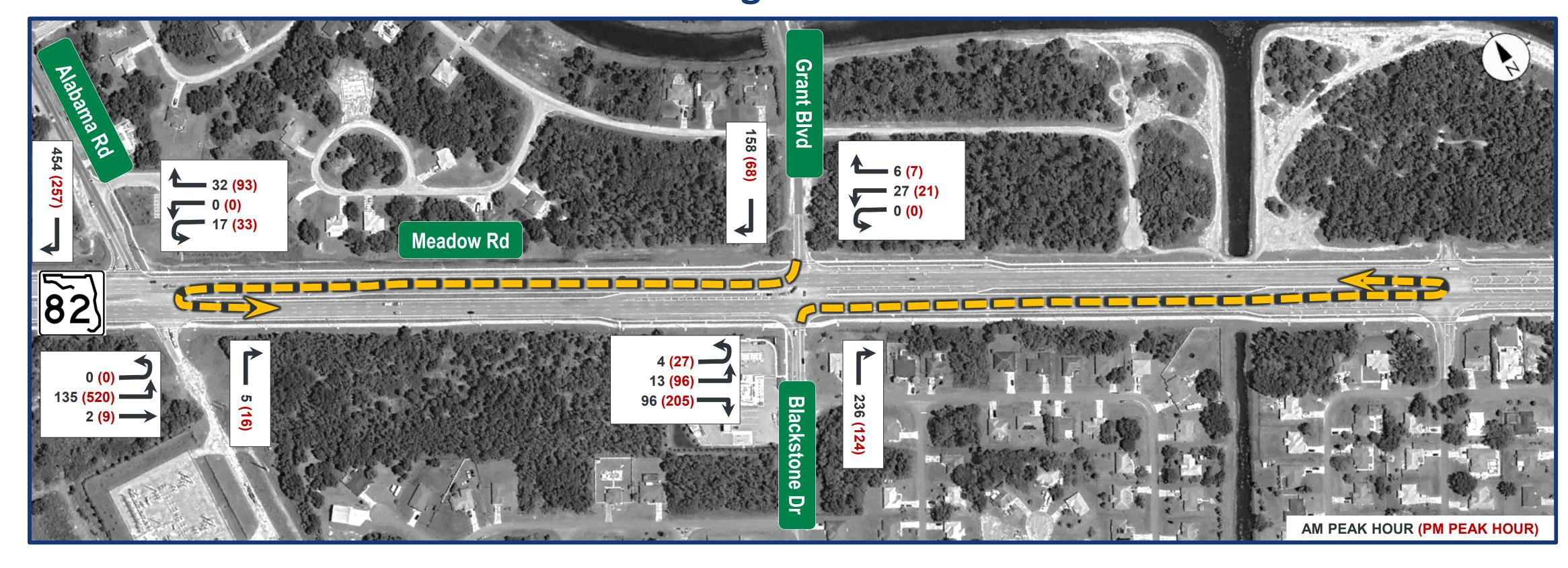


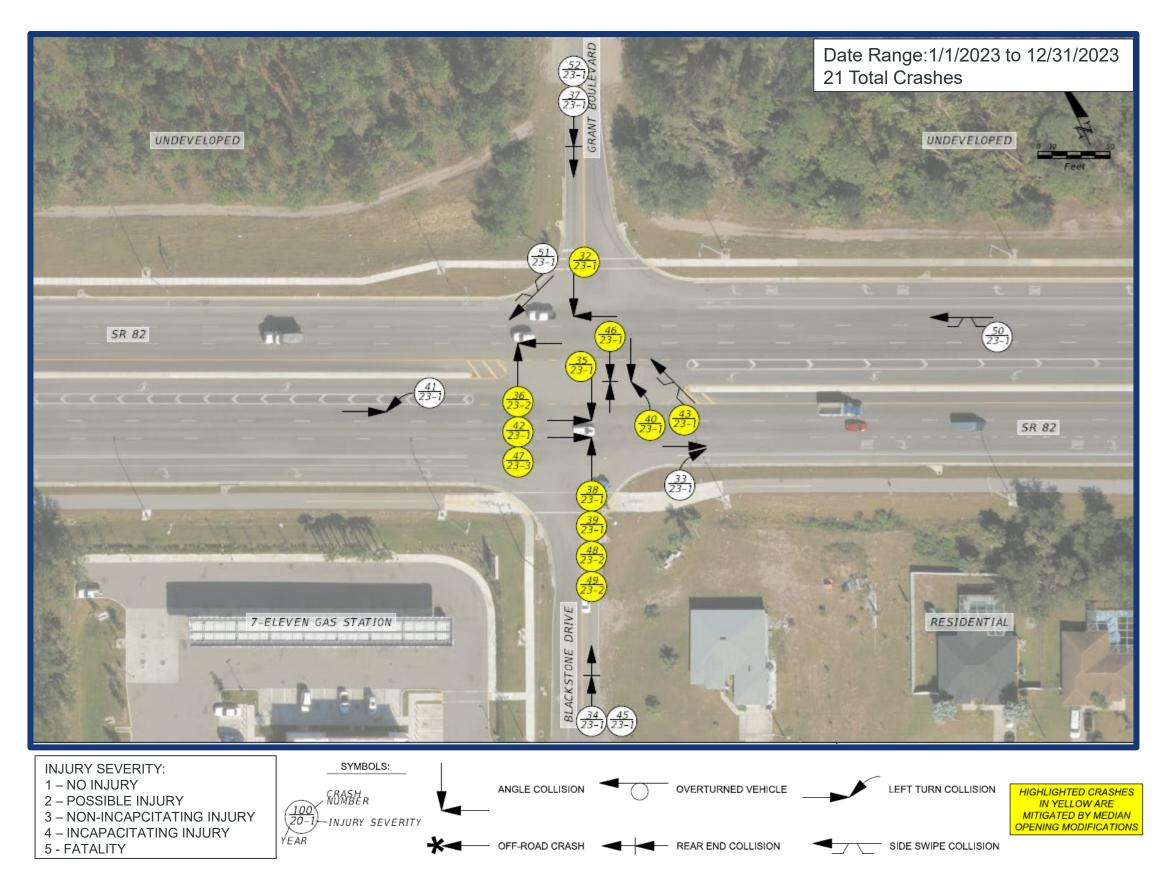
Collision History (3 years, 52 crashes)





Rerouted Turning Movement Volumes



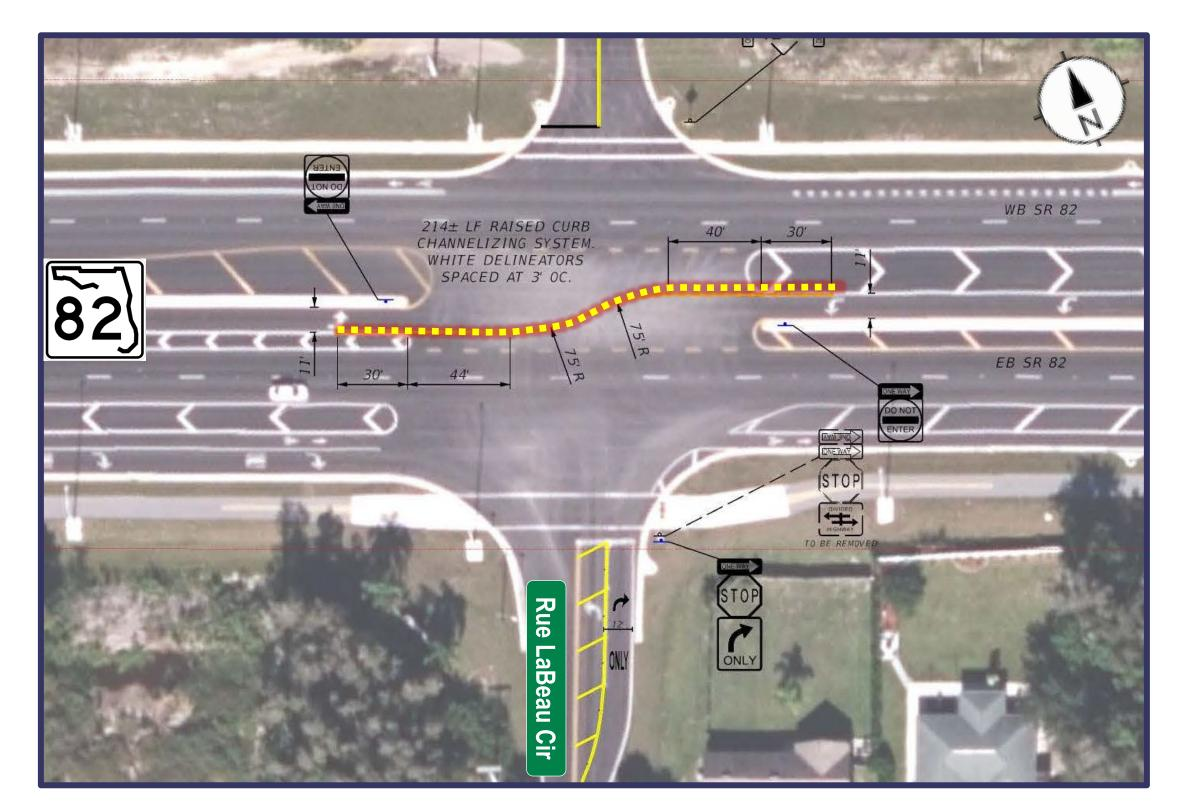


Median Opening Type		Reported Crash Totals 1/1/2021 to 12/31/2023						
Existing	Proposed	Fatal and Incapacitating Crashes	Total Crashes	Correctible Crashes				
				Left-Turn & Angle Crashes from Side Street	Rear End & Other	Sideswipe	Total	
Full	Directional	0	52	27	4	4	35	

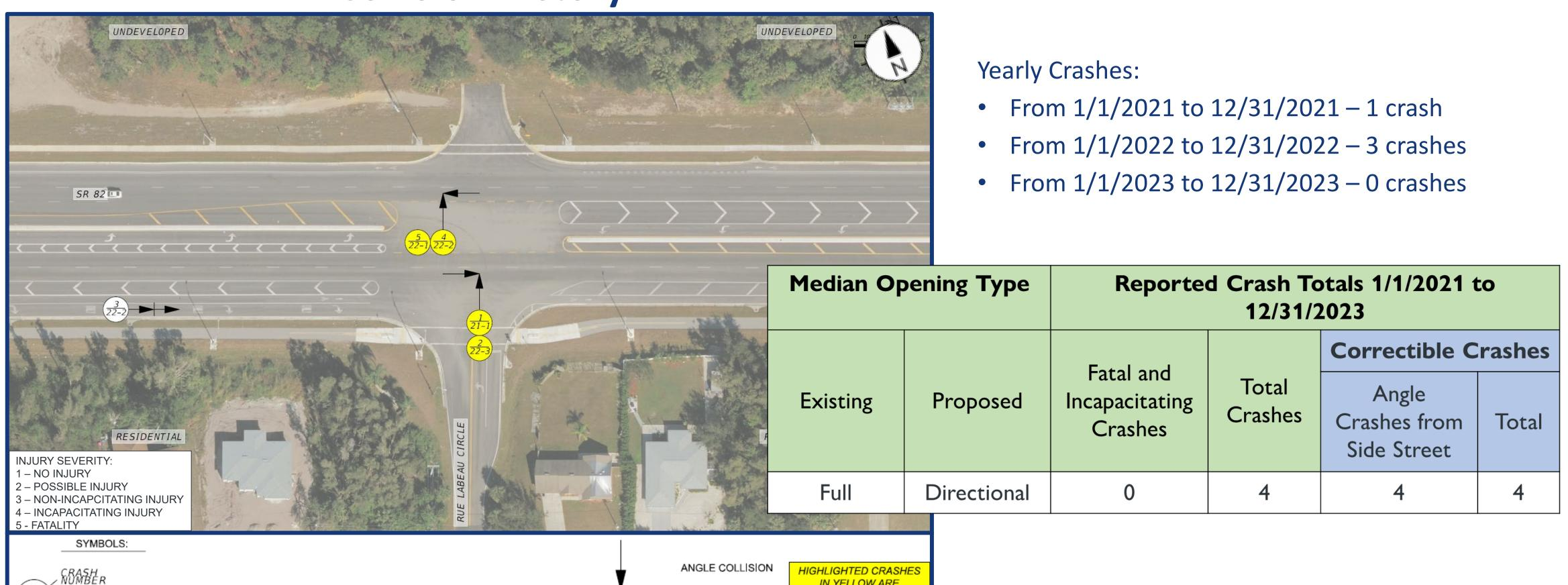


Rue Labeau Circle

Interim Improvement



Collision History

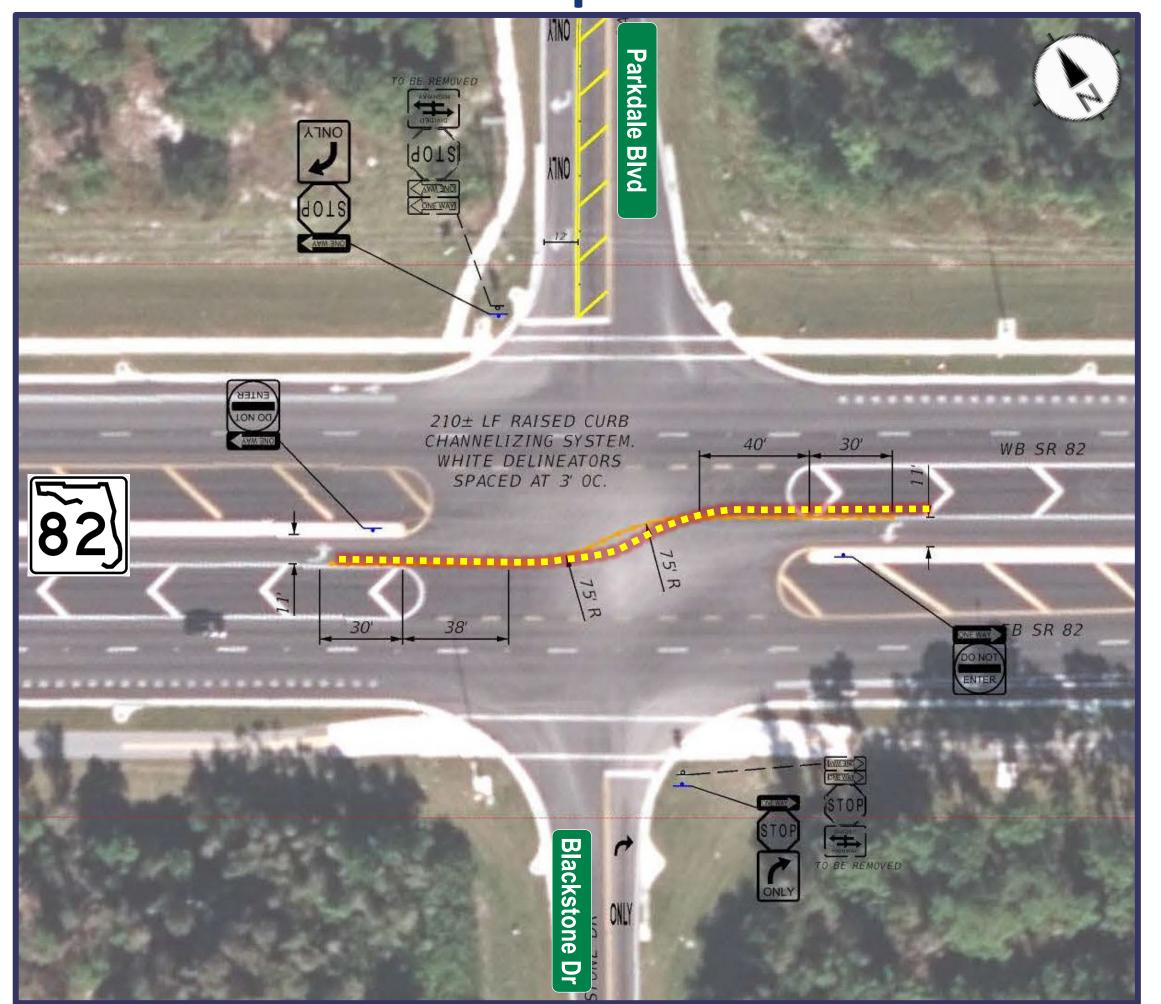


Rerouted Turning Movement Volumes

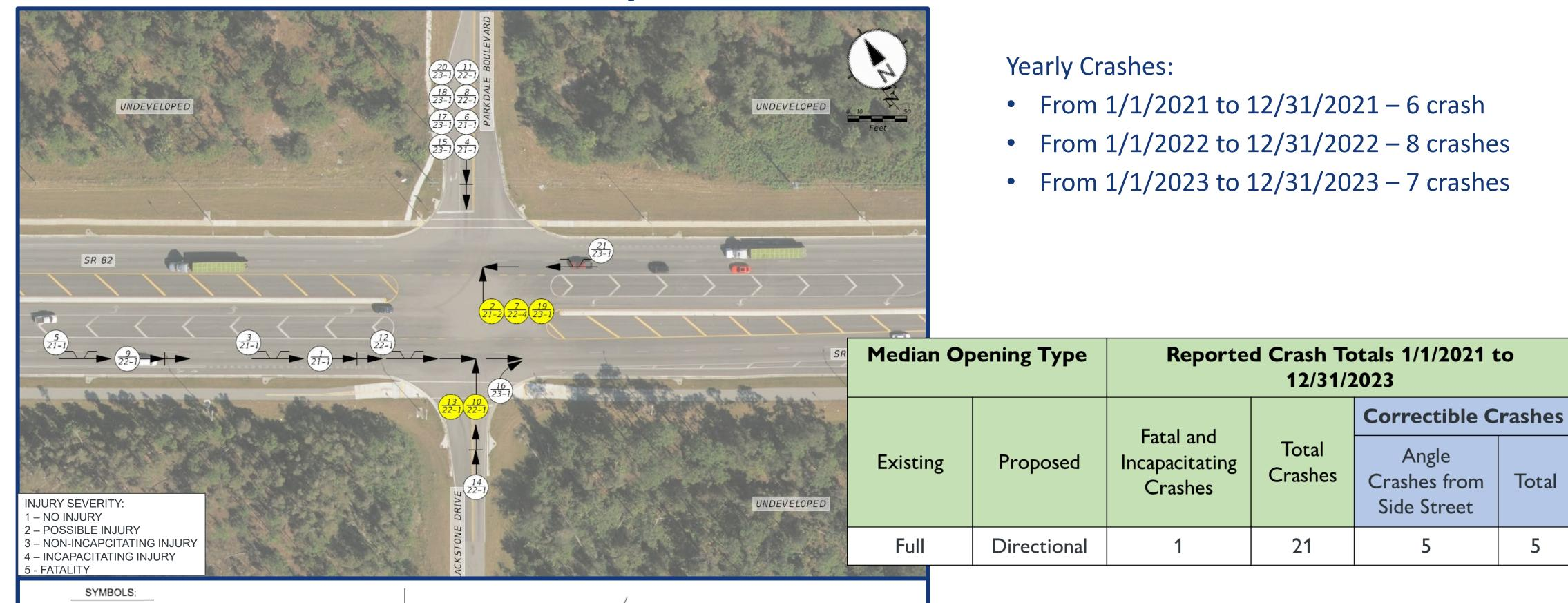


FDOT Parkdale Boulevard/Blackstone Drive

Interim Improvement



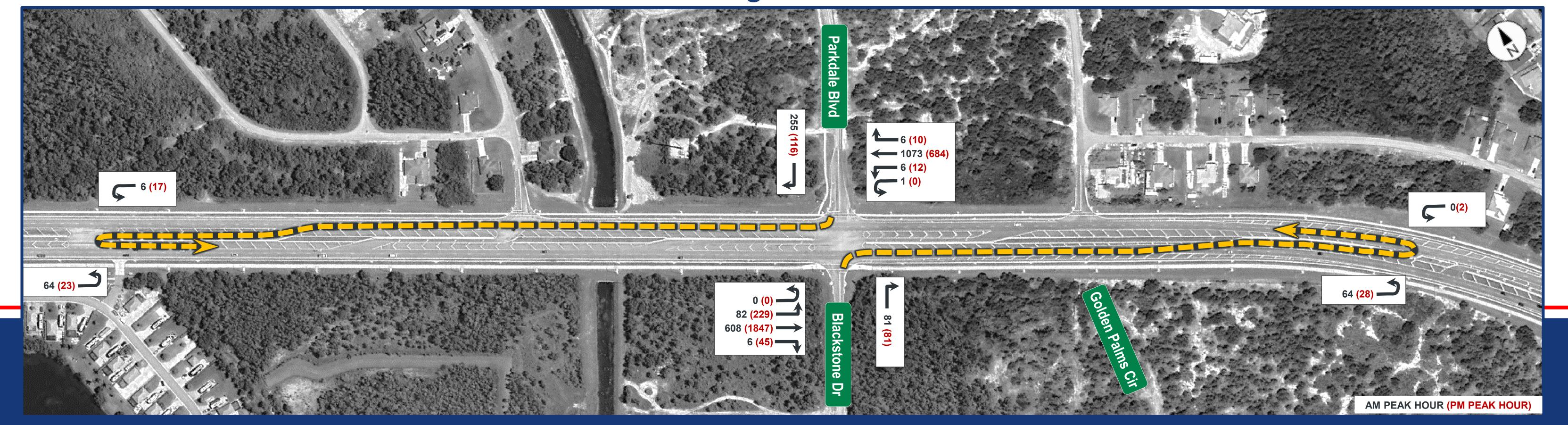
Collision History



SIDE SWIPE COLLISION

Rerouted Turning Movement Volumes

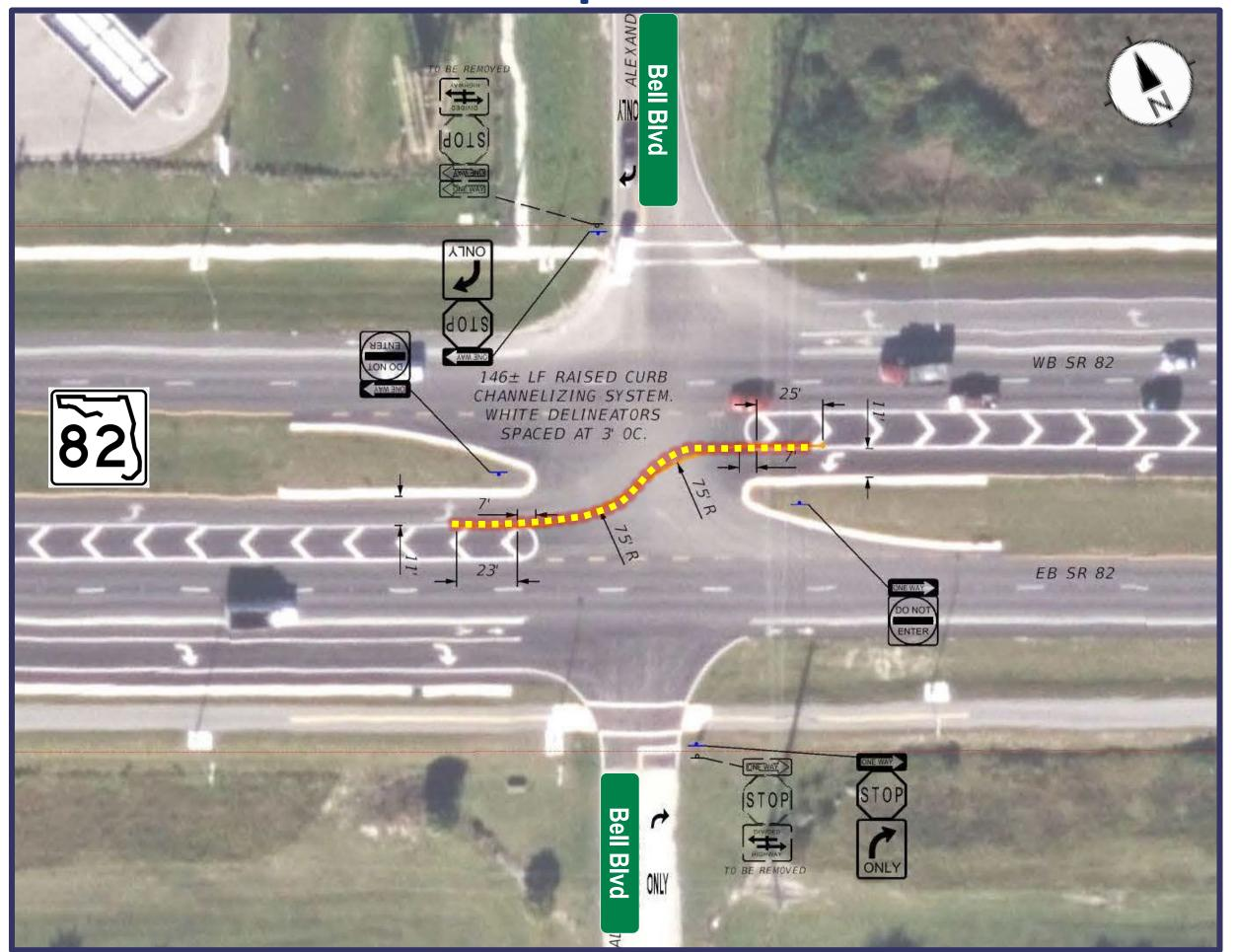
20-1 INJURY SEVERITY



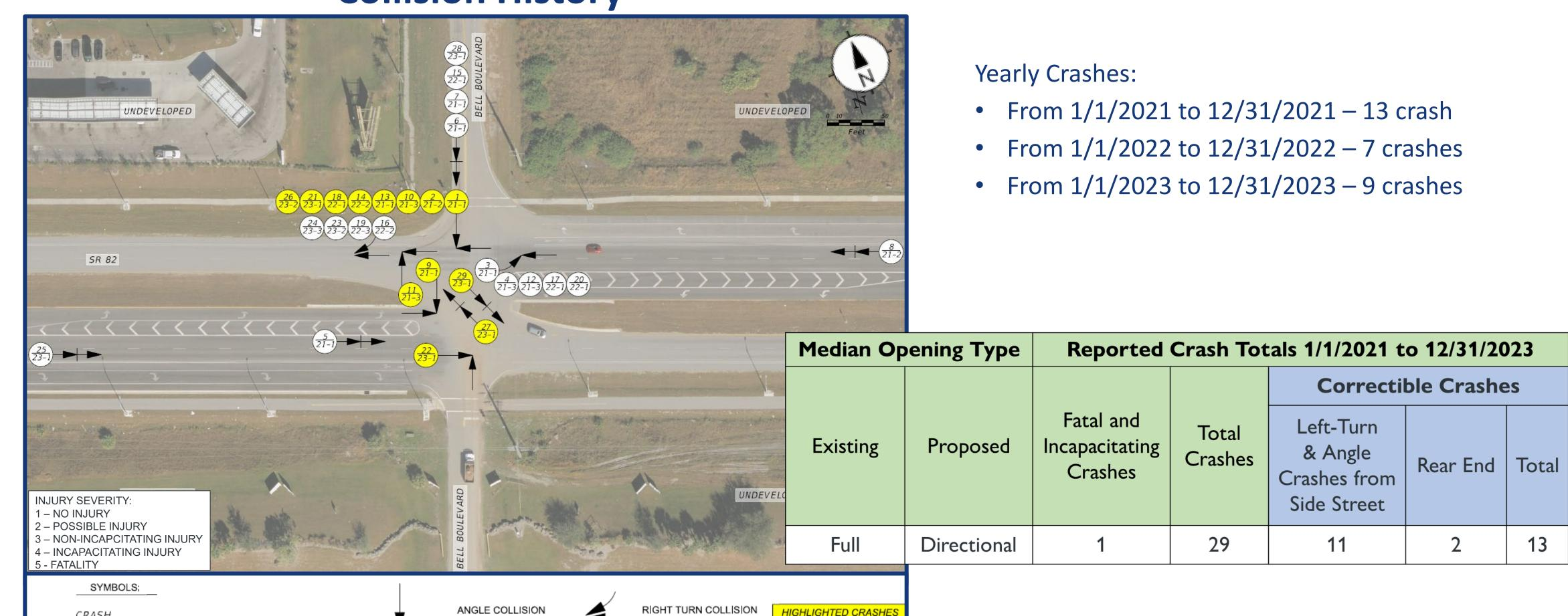


Bell Boulevard

Interim Improvement



Collision History



SIDE SWIPE COLLISION

Rerouted Turning Movement Volumes

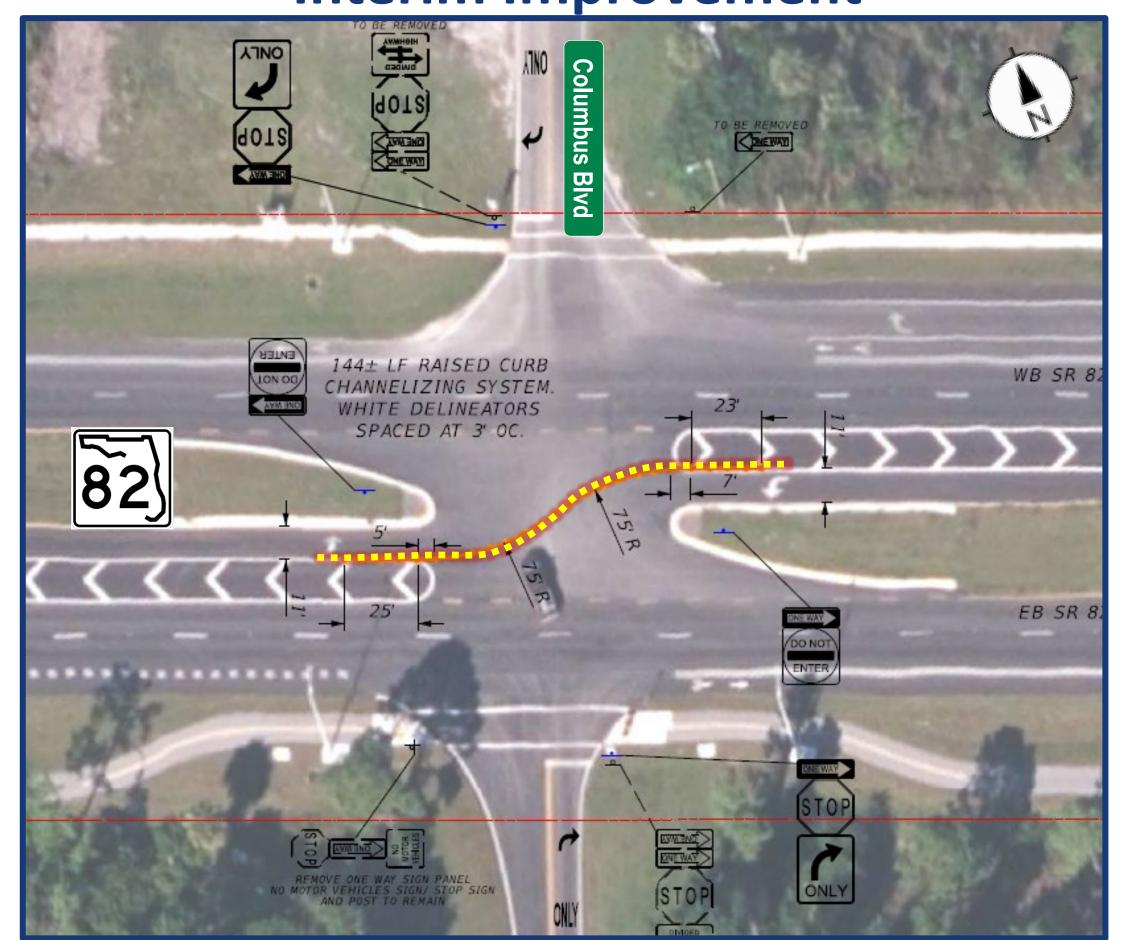
100 NUMBER 20-1 INJURY SEVERITY



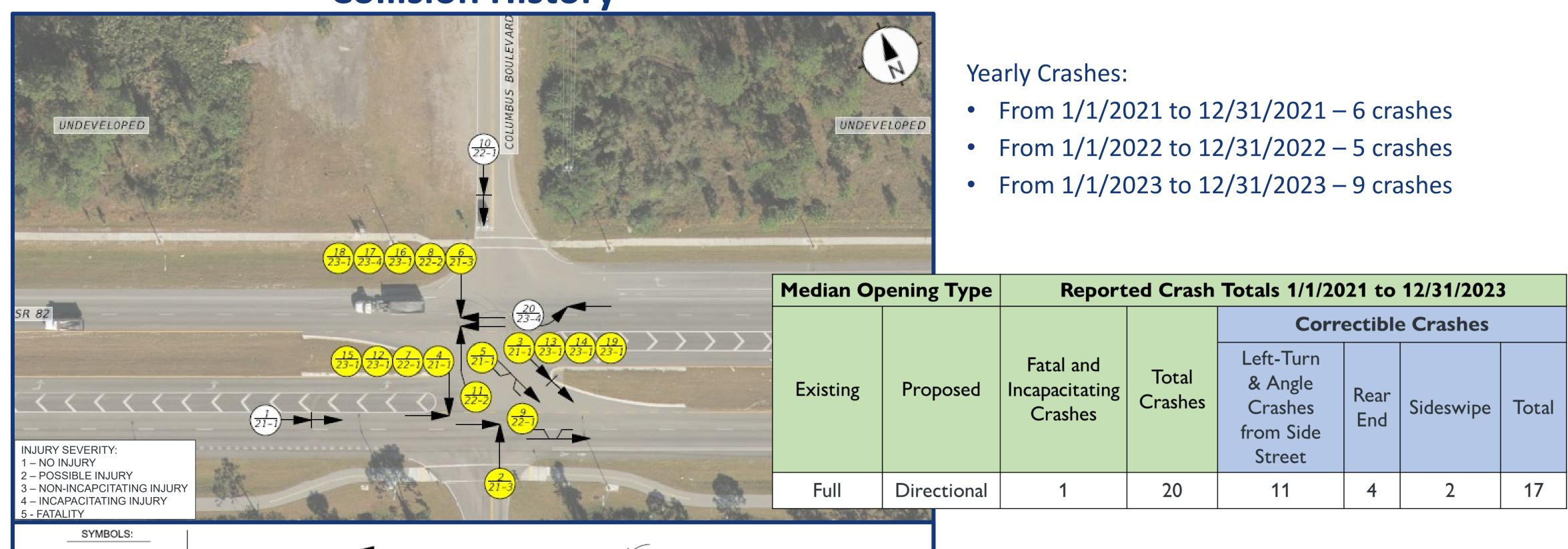


Columbus Boulevard

Interim Improvement



Collision History



Rerouted Turning Movement Volumes

FEAR END COLLISION SIDE SWIPE COLLISION

