

#### FROM LORRAINE ROAD TO CR 675/ WATERBURY ROAD

Contract No.: 17109 FMNs: 41450622201 | 41450623201

#### **DEL WEBB HOME OWNERS ASSOCIATION MEETING**



### PROJECT MANAGEMENT



## David C. Turley, PE FDOT Project Manger

david.turley@dot.state.fl.us (863) 519-2255

#### PROJECT LOCATION



**Begin Project** 



**End Project** 

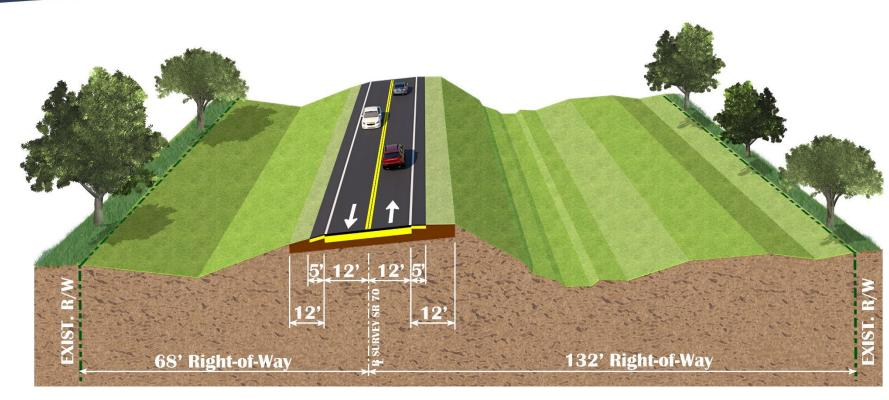
#### SR 70 from Lorraine Rd. to CR 675 in Manatee County

- Project Length: 6.1 miles
- Emerging Strategic Intermodal System (SIS)
- East-west hurricane evacuation route
- Major truck route linking 1-75 and 1-95
- Context Classification = CR3
- Proposed Design Speed
  - LORRAINE ROAD TO GREENBROOK AVENUE= 45 MPH
  - GREENBROOK AVENUE TO CR 675= 50 MPH



#### EXISTING ROADWAY





Off centered alignment

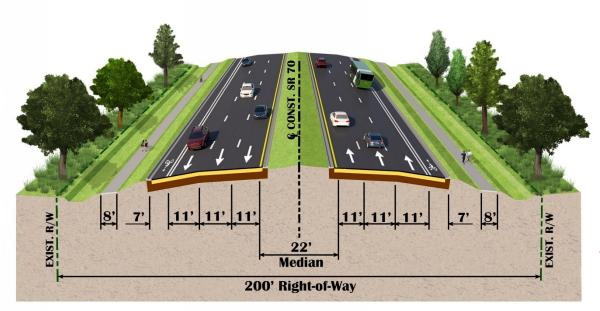
- Rural two-lane undivided roadway
- Two 12-foot travel lanes
- 12-foot shoulders (five-foot paved)
- Existing Design speed = 65 mph
- Existing Posted speed = 60 mph

## PROPOSED ROADWAY- SEGMENT 1



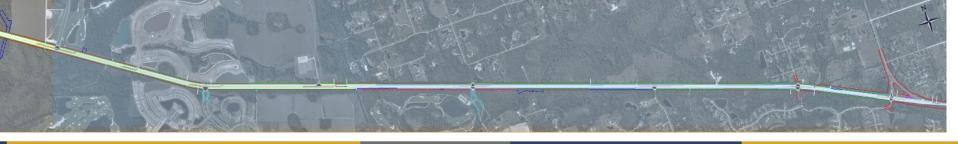
- Six-lane divided roadway
- Three 11-foot travel lanes
- 7-foot buffered bike lane
- 22-foot median
- Curb and gutter on inside and outside
- 8-foot sidewalks
- Proposed design speed = 45 mph

Greenbrook




**Centered Alignment** 

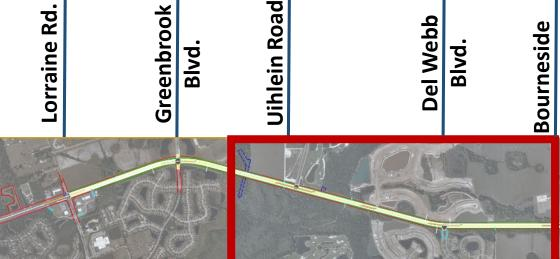


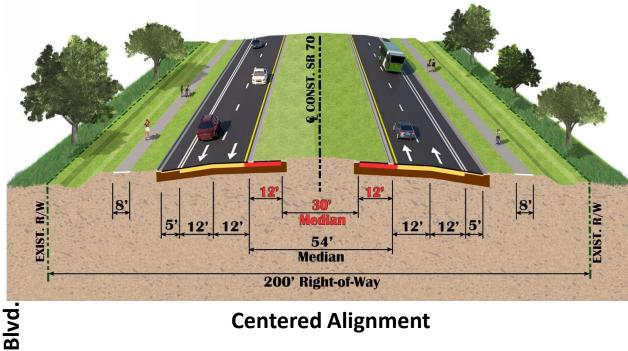


#### PROPOSED ROADWAY- SEGMENT 2



- Four-lane divided roadway (Expandable to future 6 lanes)
- Two 12-foot travel lanes
- 5- foot outside paved shoulders
- 54-foot median
- Curb and gutter on inside and outside
- 8-foot sidewalks
- Proposed design speed = 50 mph





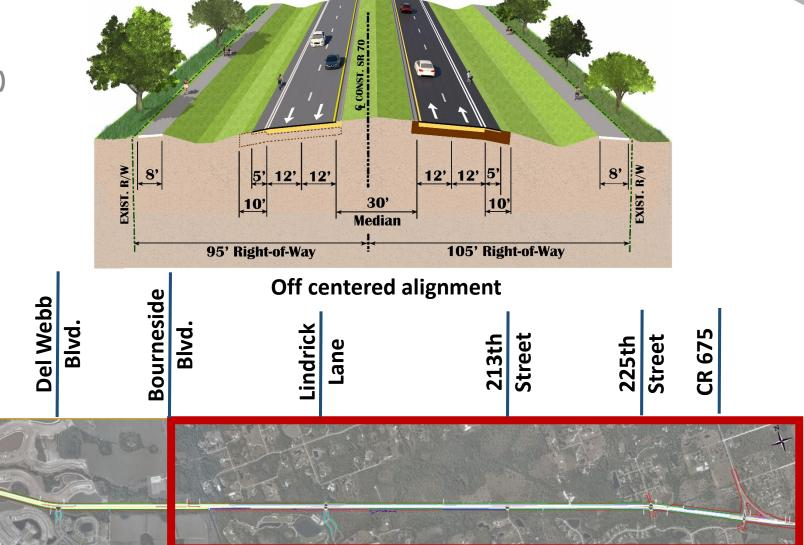
**Centered Alignment** 

#### PROPOSED ROADWAY- SEGMENT 3





- Two 12-foot travel lanes
- 10-foot outside shoulders (5' paved)
- 30-foot median
- Curb and gutter on inside
- 8-foot sidewalks
- Pavement savings on the WB road
- Proposed design speed = 50 mph



Lorraine Rd.

Greenbrook Blvd. **Uihlein Road** 

7

#### PROJECT OVERVIEW



- Existing Signalized Intersection
  - **LORRAINE ROAD**
- Proposed Signalized Intersection
  - GREENBROOK BOULEVARD

Lorraine Rd.

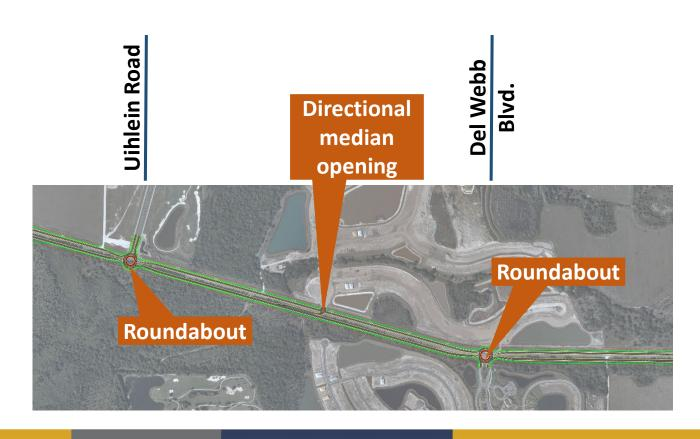
Greenbrook



#### PROJECT OVERVIEW



- Proposed Roundabouts
  - UIHLEIN ROAD
  - DEL WEBB BOULEVARD
- Roundabouts assessed through FDOT Intersection Control Evaluation (ICE)

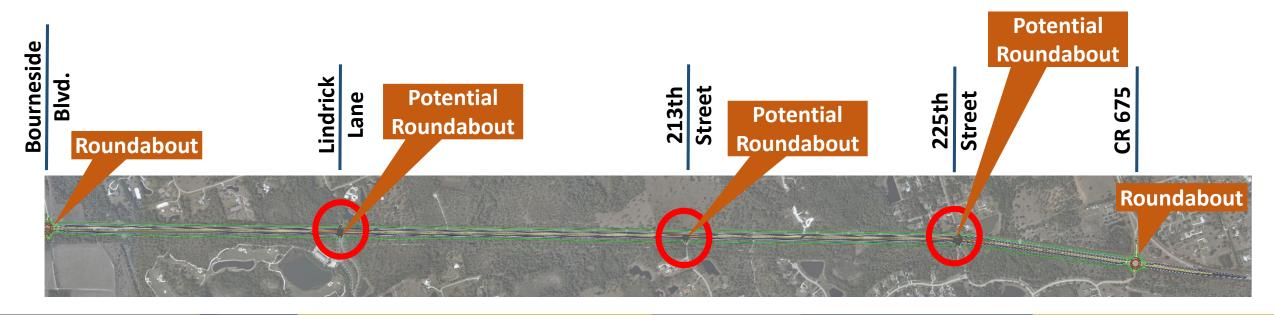


#### PROJECT OVERVIEW



- Proposed Roundabouts
  - BOURNESIDE BOULEVARD
  - **CR 675**
- Roundabouts assessed through FDOT Intersection Control Evaluation (ICE)

- Potential Roundabouts Locations
  - **LINDRICK LANE**
  - ■213<sup>TH</sup> STREET
  - 225<sup>TH</sup> STREET



## DEL WEBB



#### Roundabout Evaluation

- ROUNDABOUT ALTERNATIVE PERFORMED BETTER THAN SIGNALIZED INTERSECTION
- PROVIDES A SAFER MORE CONTROLLED INTERSECTION
- REDUCE POTENTIAL FOR SEVERE ACCIDENTS

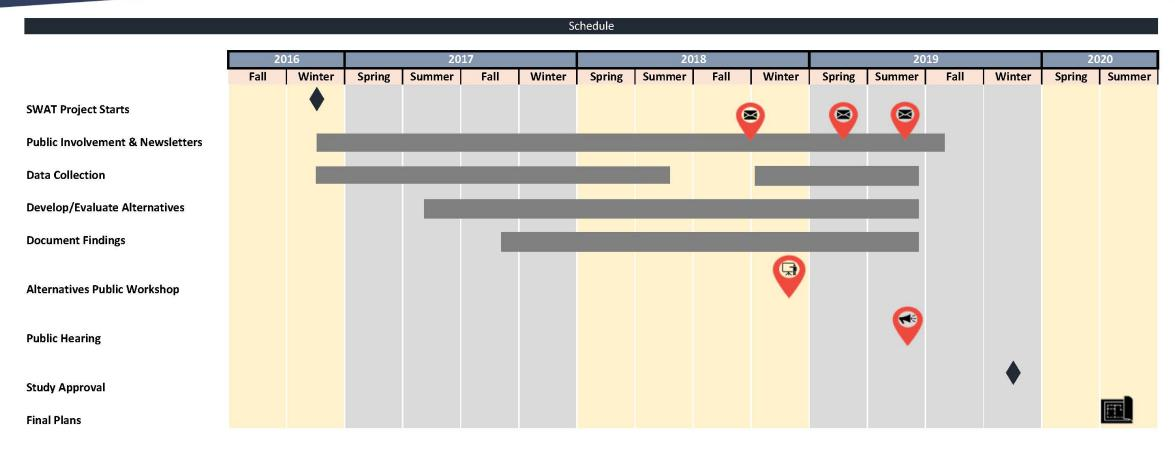
#### Two Lane Roundabout

■ TURNS LANES TIE INTO LANE
CONFIGURATION ON DEL WEBB
BOULEVARD



### PROJECT SCHEDULE








# CONSTRUCTION COST AND FUNDING SCHEDULE



Approximate Project Construction Cost	
Proposed Alternative	\$67,333,400
No Build	\$0
Funding Schedule	
Phase	Fiscal Year
<b>Phase</b> Design	Fiscal Year 2017

## QUESTIONS





For more information visit the project website at: <a href="http://swflroads.com/sr70/lorrainerdtocr675/home.html">http://swflroads.com/sr70/lorrainerdtocr675/home.html</a>