

SR 70 PD&E Study – Lorraine Road to CR 675 (Waterbury Road) Manatee County

FPID Nos. 414506-2-22-01 & 414506-2-32-01

Public Hearing August 6, 2019

The environmental review, consultation, and other actions required by applicable federal environmental laws for this project are being, or have been, carried out by the Florida Department of Transportation (FDOT) pursuant to 23 U.S.C. §327 and a Memorandum of Understanding dated December 14, 2016 and executed by the Federal Highway Administration and FDOT.

Title VI Public Hearing • August 6, 2019



This project has been developed in compliance with Title VI of the Civil Rights Act of 1964 and related statutes. Public participation is solicited without regard to race, color, national origin, age, sex, religion, disability, or family status. Persons wishing to express their concerns about Title VI may do so by contacting either:

Cynthia Sykes FDOT District One Title VI Coordinator

Florida Department of Transportation 801 North Broadway Avenue Bartow, FL 33830 (863) 519-2287 Cynthia.Sykes@dot.state.fl.us Jacqueline Paramore State Title VI Coordinator Equal Opportunity Office - MS 65 605 Suwannee Street Tallahassee, FL 32399-0450 (850) 414-4753 Jacqueline.Paramore@dot.state.fl.us

SR 70 from Lorraine Road to CR 675 Manatee County, Florida

FPID Nos. 414506-2-22-01 & 414506-2-32-01



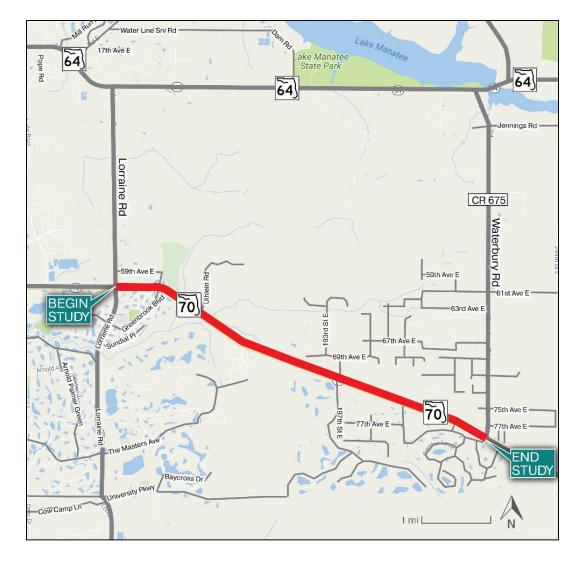
The environmental review, consultation, and other actions required by applicable federal environmental laws for this project are being, or have been, carried out by the Florida Department of Transportation, pursuant to 23 United States Code Section 327 and a Memorandum of Understanding dated December 14, 2016 and executed by the FHWA and FDOT.



Project Location



- Begins at Lorraine Road
- Ends at CR 675 (Waterbury Road)
- Distance of 6.1 miles





Objectives of a PD&E Study

- PD&E study includes a comprehensive evaluation of project effects on:
 - Social
 - Cultural
 - Natural
 - Physical resources
- Complies with the National Environmental Policy Act (NEPA) of 1969, Title 42 United States Code (U.S.C.) § 4321, et seq.
- Required for federal funding





- Improve traffic operating conditions
- Accommodate projected travel demand, specifically increased commuter and freight traffic along the corridor
- Enhance safety along the project corridor
- Improve connectivity to the regional transportation network
- Support freight and goods movements and economic competitiveness

Accelerated Project Development Process



- Design phase typically follows the Project Development and Environment (PD&E) phase
- For this project the PD&E study is being completed concurrently with the design
- Advances the project quickly towards implementation



- Evaluate widening the existing two-lane undivided roadway to a four-lane or six-lane divided roadway
- Document the need for roadway improvements within the SR 70 project corridor
- Determine the least environmentally impactful improvements necessary to address future transportation needs









Stakeholder Coordination

- Sarasota-Manatee Metropolitan Planning Organization (MPO)
 - The project is included in the MPO's 2040 Long Range Transportation Plan, Financially Feasible Plan, and in the FY 2016/2017 – 2020/2021 Transportation Improvement Program (TIP)
- Manatee County
- Environmental permitting agencies
- Lakewood Ranch
- Adjacent developments currently under construction: Del Webb, Lennar Homes

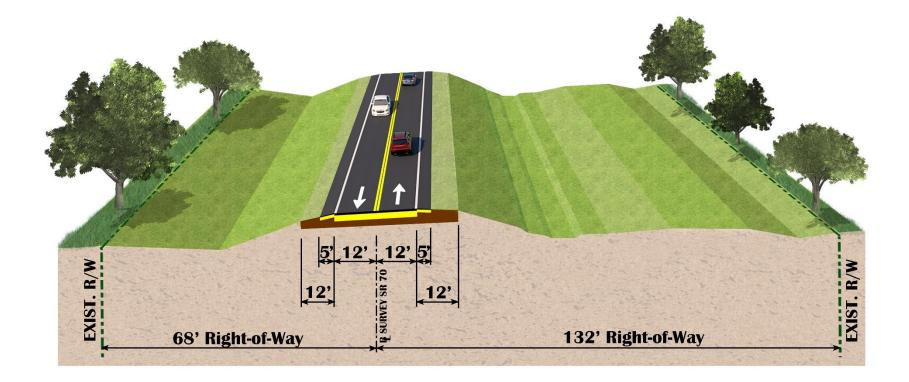


Existing Roadway

- Rural principal arterial highway
- Emerging Strategic Intermodal System highway corridor
- Evacuation route
- Regional freight mobility corridor
- Primary east-west facility in Manatee County

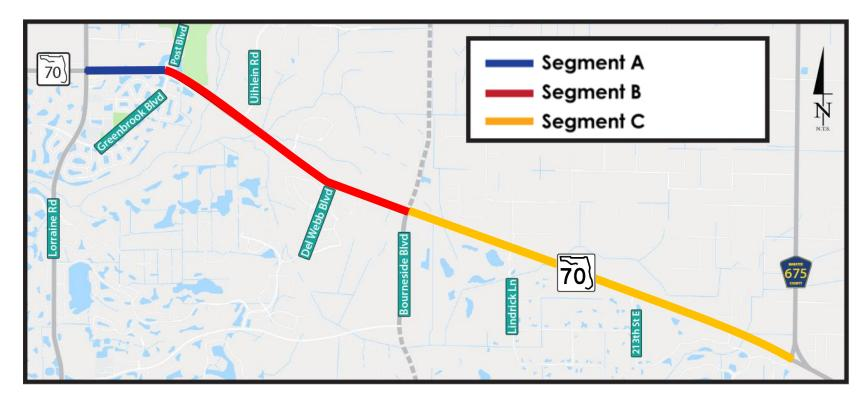


Existing Roadway





Project Design Segments



Segment A

Lorraine Road to east of Greenbrook Boulevard (0.66 miles)

Segment B

East of Greenbrook Boulevard to Bourneside Boulevard (2.19 miles)

Segment C

Bourneside Boulevard to CR 675 (3.24 miles)



Segment A

Lorraine Rd to east of Greenbrook Blvd

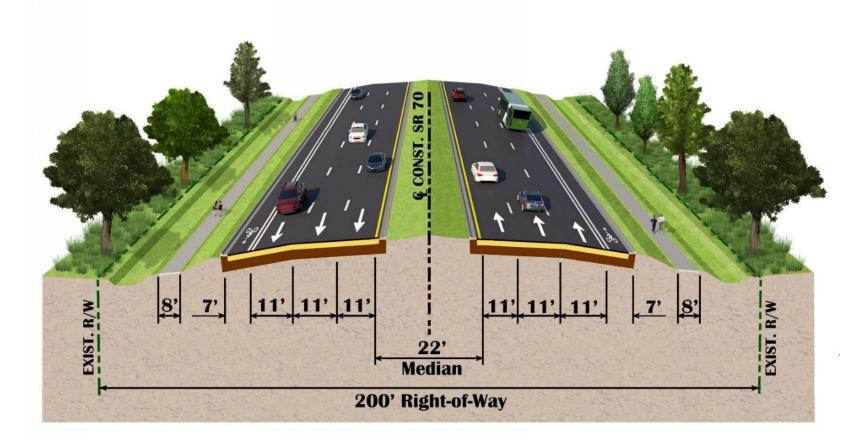
- Right-of-way width is 200 feet
- Existing six-lane section west of Lorraine Road
- Proposed speed limit 45 mph





Segment A – Proposed Typical Section

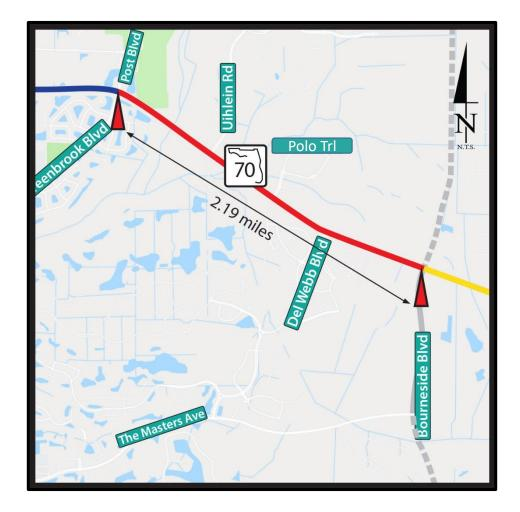
SR 70 from Lorraine Road to east of Greenbrook Boulevard



Segment B

East of Greenbrook Blvd to Bourneside Blvd

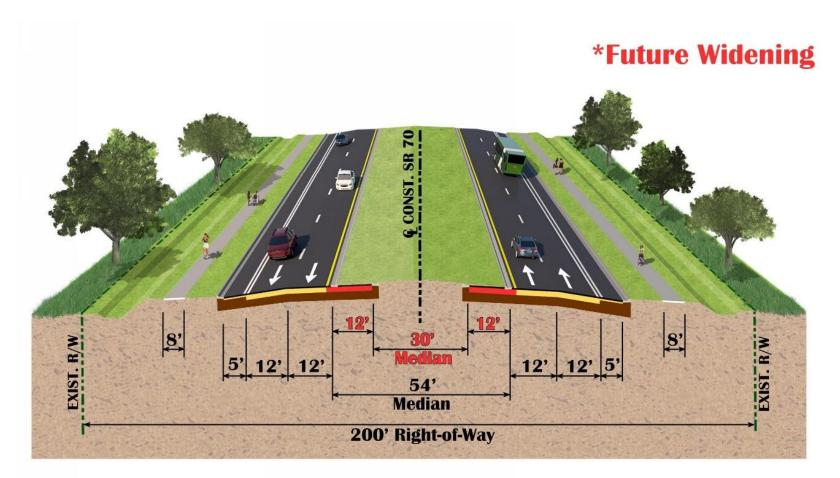
- Right-of-way width is 200 feet
- Proposed speed limit 50 mph
- New roadway, Bourneside Boulevard, being constructed by Lakewood Ranch. Will eventually extend from University Parkway north to SR 64





Segment B – Proposed Typical Section

SR 70 from east of Greenbrook Boulevard to Bourneside Boulevard

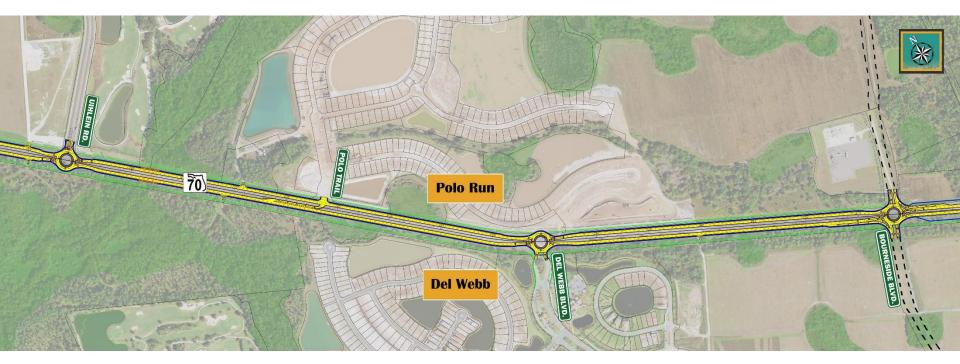




Segment B – Proposed Roundabouts

Minimal additional right-of-way will be needed to construct proposed roundabouts at:

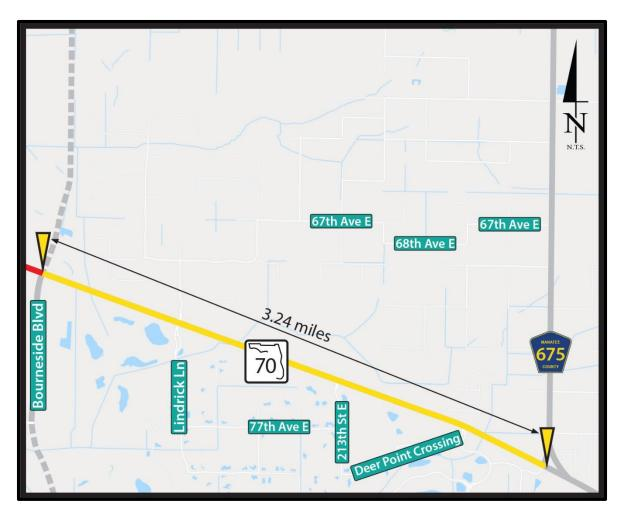
- Uihlein Road
- Del Webb Boulevard
- Bourneside Boulevard



Segment C

Bourneside Blvd to CR 675 (Waterbury Rd)

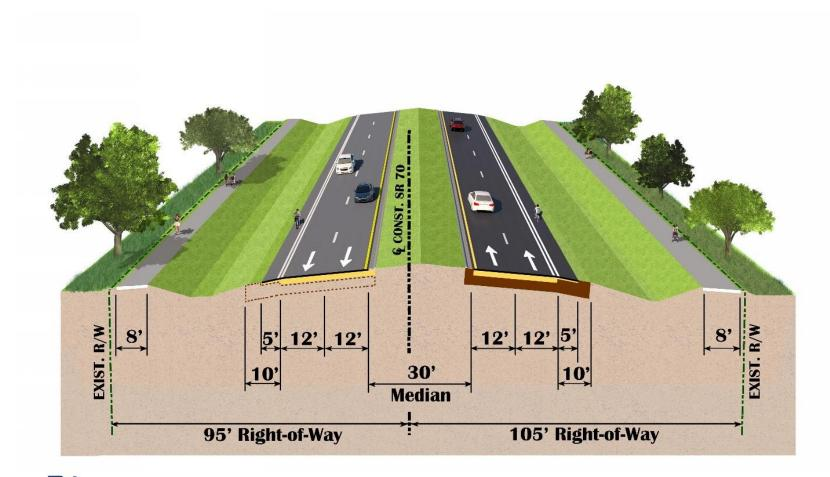
- Right-of-way width is predominantly 200 feet
 - Varies near the CR 675 intersection from 218 feet to 247 feet
- Proposed speed limit 50 mph





Segment C – Proposed Typical Section

SR 70 from Bourneside Boulevard to CR 675 (Waterbury Road)



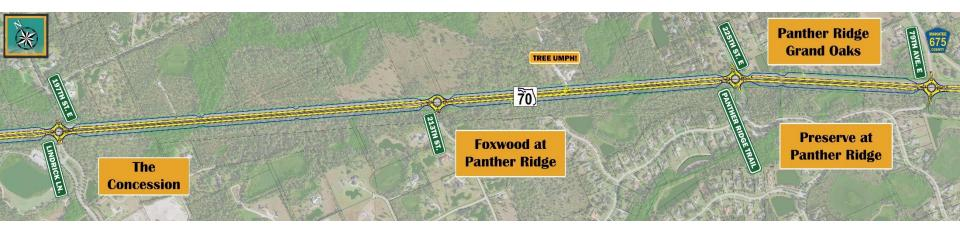
SR 70 from Lorraine Road to CR 675 (Waterbury Road)

FDC

Segment C – Proposed Roundabouts

Minimal additional right-of-way will be needed to construct proposed roundabouts at:

- 197th Street East/Lindrick Lane
- 213th Street East
- 225th Street East/Panther Ridge Trail
- County Road 675



Advantages

- No construction costs
- No right-of-way costs
- No disruption of natural, social, cultural or physical resources

Disadvantages

- Does not accomplish purpose and need for project
- Not consistent with local transportation plans
- Increased traffic congestion

Environmental Factors Evaluated

- Threatened and endangered species
- Wetlands and floodplains
- Stormwater management
- Noise
- Right-of-way requirements and relocations
- Contamination
- Cultural and historic resources
- Land use
- Air quality
- Construction effects
- Aesthetics

Threatened and Endangered Species

- No Effect
 - Crested caracara
 - Florida grasshopper sparrow
 - Florida scrub jay



- May affect, but is not likely to adversely affect
 - American alligator
 - Eastern indigo snake
 - Wood stork







Threatened and Endangered Species

- No Effect Anticipated
 - Many-flowered grasspink
 - Tampa vervain
 - Lowland loosestrife
 - Florida spiny-pod
 - Great orchid
 - Toothed maiden fern
 - Broad-leaved nodding caps
- No Adverse Effect Anticipated
 - Gopher tortoise
 - Florida sandhill crane
 - Southeastern American kestrel
 - Little blue heron
 - Roseate spoonbill
 - Tricolored heron









Wetlands and Floodplains

- Wetlands evaluated in accordance with Executive Order 11990 "Protection of Wetlands"
 - 5.6 acres of wetlands
 - 3.9 acres of surface waters
- Floodplains evaluated in accordance with Executive Order 11988 "Floodplain Management"
 - 42.2 acres of floodplains







Right-of-Way Requirements & Relocations

- Right-of-Way
 - Roundabout Locations
 - Stormwater Ponds
 - Floodplain Compensation Areas
- Right-of-Way and Relocation Program
 - Florida Statute, Section 339.09
 - Uniform Relocation Assistance & Real Property Acquisition Act of 1970



REPRESENTANTE DEL PROPIE

EXPROPENDENT A Ota persona para que eserte dicante las registaciones y trabajaremos or apresentante para resolver cualquier proteirea. Si uso

sease general demotio cer al di astrato de Flanda, en el inventionnario in sincrearios cancentitos que calenda le pequeal abogado. No obstance, la surara de las heroarios appañato que el 2000 porte alestar timitada par las levas. En case de que no hegiereros a un secundo muna sobre al peneto de compositivo, posicientes escalar levas no muna tempo escençasante, la cual ne ocurrez antes edita a parterio escençasante, la hegiera cuanto desta de las a parterio escençasante, la hegiera cuanto desta de las espertos escençasantes, la hegiera cuanto desta de las parterios escençasantes de hegiera cuanto desta de las parterios de la facha en que la hegiera cuanto desta de las parterios de

 encite. Sin enteringo, el PCOT segune regionento con usied o su representante charante todo el proceso de lligo.
INFORMACIÓN DE CONTACTO DEL FDOT Si doceses tener capitas del averas, respes de servidundere

> offection exists documentos en un legos de 15 días a partir de la fecha de selecitud. Ein embarge, es pesible que algunos de estes documentos no están tatos al momento de su adeitad, por lo que la informaciones la fecha en que a envinemente la versalin completa de la información nobicítuda o la sumante completa de la información máis estadandos que benerenne a la información máis estadandos que benerenne a la información máis

No dude en contacternos el terceros. No dude en contacternos el tene preguntes adicionales recesita más información sobre el proyecto o el proceso d

Marcella molecular data de la general de la processa de de la construcción data de la general de la construcción de la constr





Contamination

- Contamination Screening
 - 2 sites ranked high risk potential
 - 5 sites ranked medium risk potential
 - 1 site ranked low risk potential
 - 16 sites ranked no risk potential

	ETATE OF FLORIDA DEPARTMENT OF TIMBEPORTATION 600-00-03 TECHNICAL REPORT COVERSHEET 800000000000000000000000000000000000
	LEVEL 1 CONTAMINATION SCREENING EVALUATION REPORT (MAINLINE)
	Florida Department of Transportation District 1
	SR 70
	Limits of Project: from Lorraine Road to CR 675/Waterbury Road
	Manatee County, Florida
	Financial Management Number: 414506-2
ntial	ETDM Number: 14263
TCIGI	Date: MARCH 2019
	The environmental review, consultation, and other actions required by applicable federal environmental laws for this project are being, or have been, carried out by FDOT pursuant to 23 U.S.C. § 327 and a Memorandum of Understanding dated December 14, 2016 and executed by FHWA and FDOT.



Cultural and Historical Resources

- Cultural Resource Assessment Survey
 - National Historic Preservation Act of 1966 (Public Law 89-655, as amended)
 - Florida Statutes
- Archaeological Resources
 - No resources recorded within the Area of Potential Effect
- Historic Resources
 - Four resources recorded within the Area of Potential Effect
 - None of the resources eligible for listing in the National Register of Historic Places



Additional Environmental Effects

- No change in future land use
- No adverse impacts to water quality
- No adverse impacts to air quality
- Minimal construction effects









The overall estimated project construction cost for the Build Alternative is

\$ 90.1 million

Evaluation Criteria	No-Build Alternative	Build Alternative
Centerline Length of Improvement (Feet)	N/A	32,161
Centerline Length of Improvement (miles)	N/A	6.1
Business Impacts		
Number of business relocations	0	0
Residential Impacts		
Number of residential relocations	0	0
Environmental Effects		
Archaeological/Historical sites (potential)	0	Low
Public parks, recreation areas, or wildlife refuges (acres)	None (0)	None (0)
Noise (impacted receptors)	3	0
Wetland (acres)	0.0	9.57
Floodplains (acres)	0.0	42.20
Threatened and endangered species (potential)	Low	Low
Contamination sites (high / medium)	0	5/2
Right-of-Way Needs		
Right-of-way to be acquired for roadway (acres)	0.0	0.77
Right-of-way to be acquired for stormwater facilities (acres)	0.0	66.19
Right-of-way to be acquired for floodplain compensation (acres)	0.0	44.30
Total right-of-way acres	0.0	111.26
Estimated Total Project Costs (2017 Cost)		
Wetland mitigation	\$0	\$1,131,605
Utility relocation costs	\$0	\$0
Right-of-way acquisition for roadway	\$0	\$915,000
Right-of-way acquisition for stormwater facilities	\$0	\$1,515,000
Right-of-way acquisition for floodplain compensation	\$0	\$7,780,000
Total Right-of-Way Cost	\$0	\$10,210,000
Construction cost for roadway	\$0	\$54,854,188
Construction cost for stormwater facilities	\$0	\$5,222,466
Construction cost for floodplain compensation	\$0	\$7,256,758
Total Construction Cost	\$0	\$67,333,412
Design	\$0	\$4,713,339
Construction Engineering & Inspection (15% of the Total Construction Cos	\$0	\$6,733,341
Preliminary Estimate of Engineering Cost	\$0	\$11,446,680
Preliminary Estimate of Total Project Cost	\$0	\$90,121,697



	2016 2017			2018			2019			2020							
	Q4	Q1	Q2	Q3	Q4	Q1	Q2	Q3	Q4	Q1	Q2	Q3	Q4	Q1	Q2	Q3	Q4
Project Begins	٠																
Traffic Analysis																	
Alternatives Analysis																	
Develop Preliminary Reports					•												
Public Information Meeting									☆								
Design												A					
Public Hearing/ Design Workshop												☆					
Develop Final Reports												~					
Submit Final PD&E Documents												~					
Project Completed																	۵

Report/Plan Submittals

☆ Public Meetings



Funding

• Right-of-Way Acquisition – Begins fiscal year 2020

• Construction – Begins fiscal year 2023







Public Hearing + August 6, 2019

Please provide your comments by August 16, 2019 Por favor entregue sus comentarios en o antes del 16 de Agosto del 2019

NATEE COUNTY	PUBLIC F	IEARING	08/06/
	COMMEN	TFORM	
Please p	rovide your comn	nents by August 16, 20 n o antes del 16 de Agosto	19 doi 2018
		ents regarding this proj	
four comments are importan Complete and turn in the far David Turley at <u>david turleys</u> cost marked by August 16, 20 riewing by the public and me	m at the close of the dot.state.flus by Frid 19. All comments are	meeting, or scan and en	noi your comments In
Name:			
Agency/Organization:			
Comments:			
			2
able portopation is patoled without regard ecommodations under the Americans with 1 Sport One Title IV Compliance, at (863) 52	lisabilities Art or neurons who r	applie Manufation services (then of ches	igid should contact Cardvin Sulies,
the entertoimental several personalities, and	other actions required by apple		is project and beingt, or have been,

Drop the comment form in the comment box at this meeting

OR

Send comments by mail, phone or email to: David C. Turley, P.E. (Project Manager) Florida Department of Transportation 801 North Broadway Avenue

> Bartow, FL 33830-3809 (863) 519-2255 David.Turley@dot.state.fl.us

> > OR

Visit the project website at: swf1roads.com/sr70/lorrainerdtocr675/email_updates.html

FDC	T	Florida Departm		E-Upda Search	les FL511 Mobile Sil FDOT	e Map
		Home About FDOT	Contact Us Mape	& Data Offic	es Performance	Projects
SR 70 SWAT	– from I	orraine Road to	CR 675 (Wate	erbury Rd)	PD&E Study	
SWFL Roads Home Contact Us		r / Email Updates			9	8
We encourage you to leave a commen	to participate t and/or reque	in the SR 70 SWAT projects to be added to our mail	and invite your ques	itons and comm	ents. Please use the	form beic
Under Florida law records request do the contact information of the conta	not send eler	ses are public records. If y stronic mail to this entity in w	ou do not want your itead, contact the FD	email address i OT Project Man	released in response ager, David C. Turley,	to a pub P.E., usin
		without regard to race, col	or, national origin, age	o, sox, religion, d	isability or family stat	tus
			ry Rel) PD&E Study			
FDOT Project Mar David C. Turley, P.B Florida Department 801 North Broadwa Bartow, FL 33830-2 Phone. (863) 519-2	e of Transporta y Avenue 1809	ifon				
E-mail david.turle	y@dot.state.	5.us				
	For additional	information on projects the	oughout Southwest F	londa click <u>SW</u>	LRoads.com	
Contact Us	Employme	ent MyFlorida.com Pe	rformance Statem	ent of Agency	Web Policies & Noti	ces
	() ()				da Department of Tra Consistent, Predictabl	respontation in American

- Incorporate your input into the final recommended alternative
- Submit PD&E documentation to the FDOT Office of Environmental Management for final approval





Documents



Braden River Branch Library 4915 53rd Avenue East, Bradenton, Florida FDOT District Office 801 North Broadway Avenue Bartow, Florida

Documents on display from July 15, 2019 to August 16, 2019



Hearing Compliance

- This public hearing is conducted in accordance with the
 - Federal Highway Act of 1968, as amended;
 - Chapter 23, United States Code 128;
 - Title 40, Code of Federal Regulations, Part 1500 through 1508;
 - Title 23, Code of Federal Regulations, Part 771;
 - Section 339.155, Florida Statutes;
 - Rule 14-97 of the Florida Administrative Code;
 - National Environmental Policy Act of 1969, as amended;
 - Americans with Disabilities Act of 1990;
 - Title VI of the Civil Rights Act of 1964.

Anyone who feels he or she has been discriminated against with regard to race, color, national origin, age, sex, religion, disability, or family status may complete one of the forms located at the sign-in table and mail the completed form to the address listed on the poster board.





Thank you for participating in this Public Hearing!